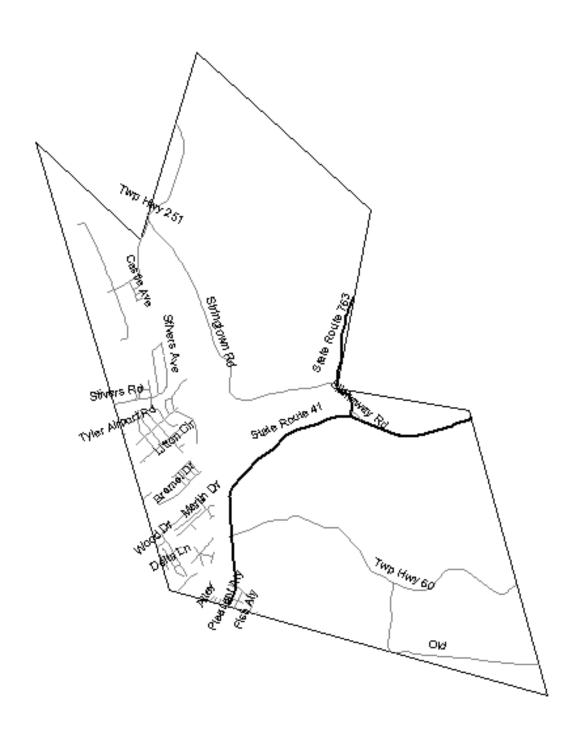
### ABERDEEN EXCHANGE AREA MAP

/1/



/1/ Material formerly appeared in P.U.C.O. No. 20, Part 4, Section 6, Sheet 1

# **AKRON EXCHANGE AREA MAP** /1/ (Page 1 of 4)

/1/ Material formerly appeared in P.U.C.O. No. 20, Part 4, Section 6, Sheet 2

## AKRON EXCHANGE AREA MAP (Page 2 of 4)

/1/



/1/ Material formerly appeared in P.U.C.O. No. 20, Part 4, Section 6, Sheet 2.1

# AKRON EXCHANGE AREA MAP (Page 3 of 4)

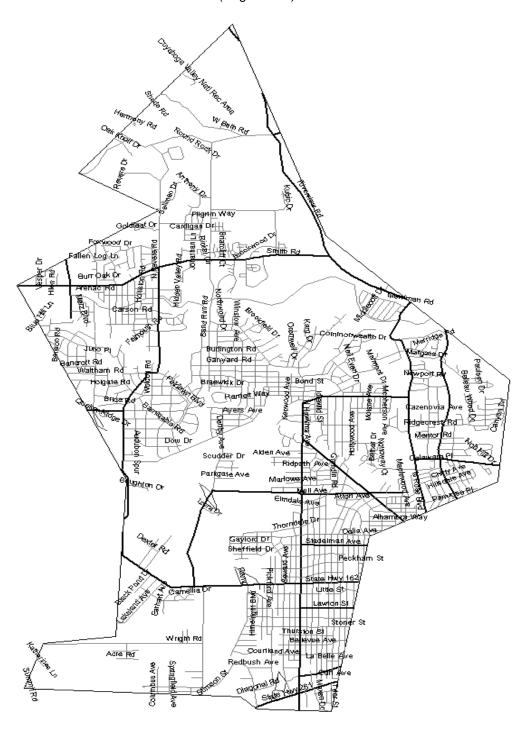
/1/



/1/ Material formerly appeared in P.U.C.O. No. 20, Part 4, Section 6, Sheet 2.2

# AKRON EXCHANGE AREA MAP (Page 4 of 4)

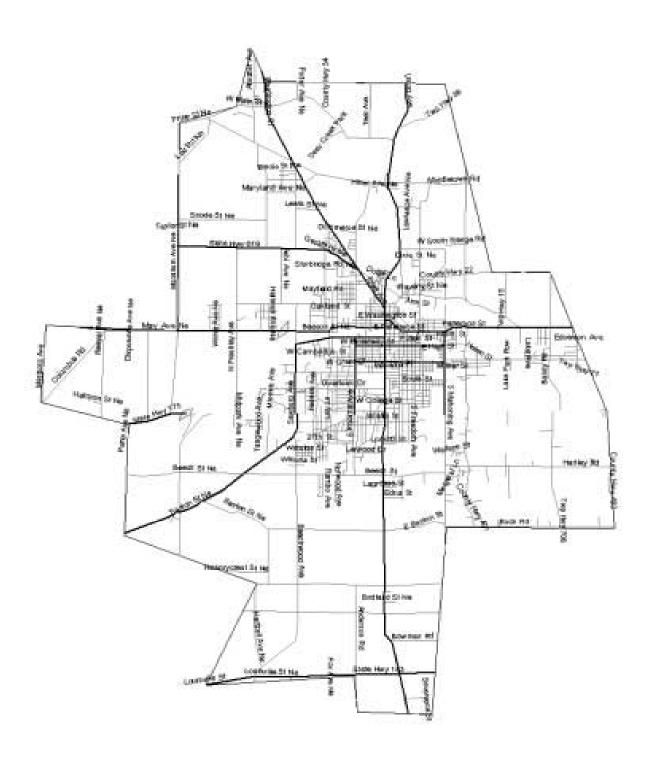
/1/



/1/ Material formerly appeared in P.U.C.O. No. 20, Part 4, Section 6, Sheet 2.3

### **ALLIANCE EXCHANGE AREA MAP**

/1/



/1/ Material formerly appeared in P.U.C.O. No. 20, Part 4, Section 6, Sheet 3

/1/

### **ALTON EXCHANGE AREA MAP**

Basaell Rd

Basaell Rd

Altron Capted Rg

Altron Capted Rg

Dibbe Rd

Altron Church St

Carman Church St

/1/ Material formerly appeared in P.U.C.O. No. 20, Part 4, Section 6, Sheet 4

/1/

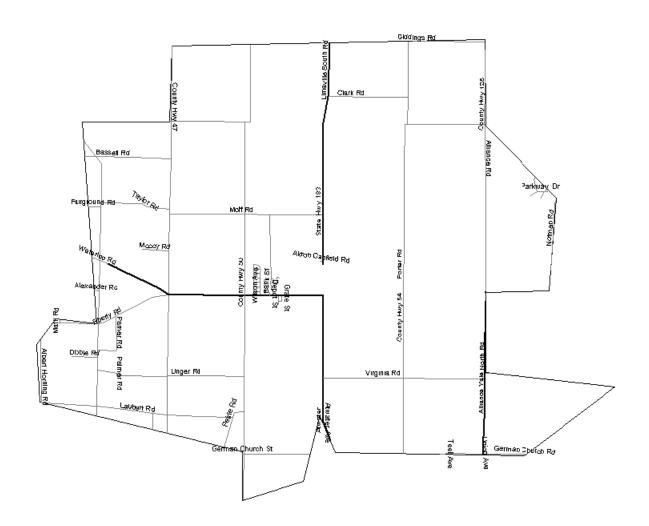
#### **ARABIA EXCHANGE AREA MAP**

Brady Creek Rd Tolo Roso Zon Husuge Bisugi County Hay 47 FWD HWY 232 Military 198 E CONNER & Zolenen Ln Two flag

/1/ Material formerly appeared in P.U.C.O. No. 20, Part 4, Section 6, Sheet 5

### ATWATER EXCHANGE AREA MAP

/1/



/1/ Material formerly appeared in P.U.C.O. No. 20, Part 4, Section 6, Sheet 6

### **BARNESVILLE EXCHANGE AREA MAP**

Zarp Hary 1990 696. A. M/92-10 14 Transfer of the second Township Road 2 (kabin Of Section (Ad Dody P.d.

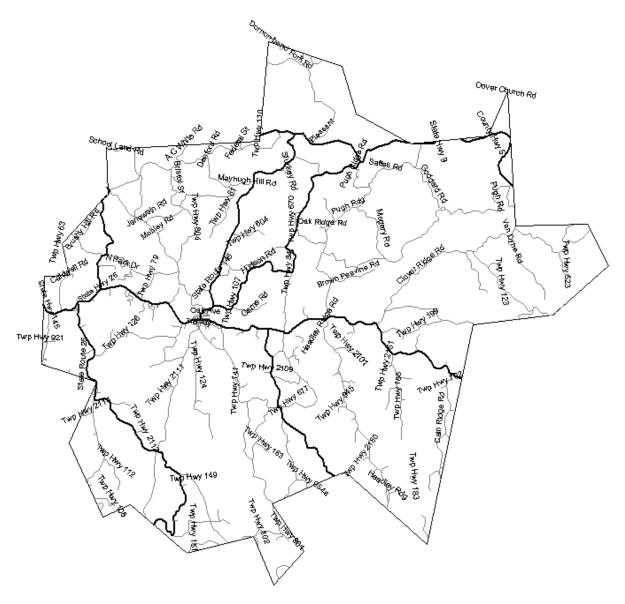
/1/ Material formerly appeared in P.U.C.O. No. 20, Part 4, Section 6, Sheet 7

ATT TN OH-15-0050 Effective: May 19, 2011

/1/

### **BEALLSVILLE EXCHANGE AREA MAP**

/1/



/1/ Material formerly appeared in P.U.C.O. No. 20, Part 4, Section 6, Sheet 8

### **BEAVERCREEK EXCHANGE AREA MAP**

Fairground Rd Foresidell pr Phil Brift Dr EWHOD RO

/1/ Material formerly appeared in P.U.C.O. No. 20, Part 4, Section 6, Sheet 9

ATT TN OH-15-0050 Effective: May 19, 2011

/1/

Original Sheet 13

/1/

#### **BEDFORD EXCHANGE AREA MAP**

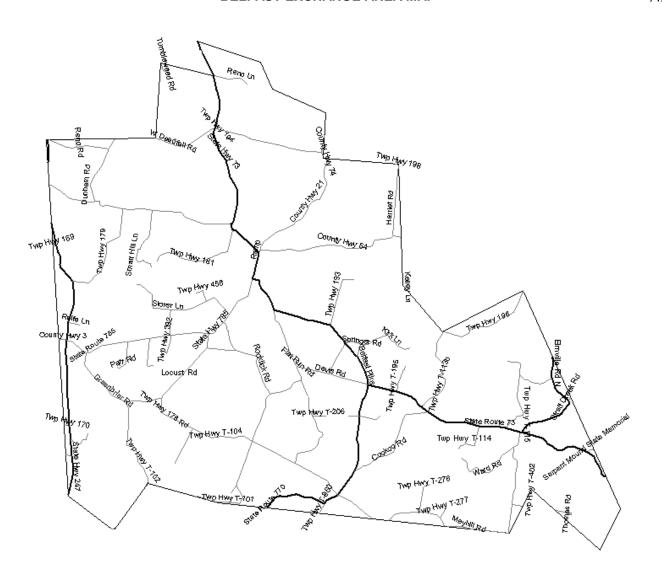
Pothskivatha Ave E (Shadele See September 20)

From the King of the Control of th

/1/ Material formerly appeared in P.U.C.O. No. 20, Part 4, Section 6, Sheet 10

#### **BELFAST EXCHANGE AREA MAP**

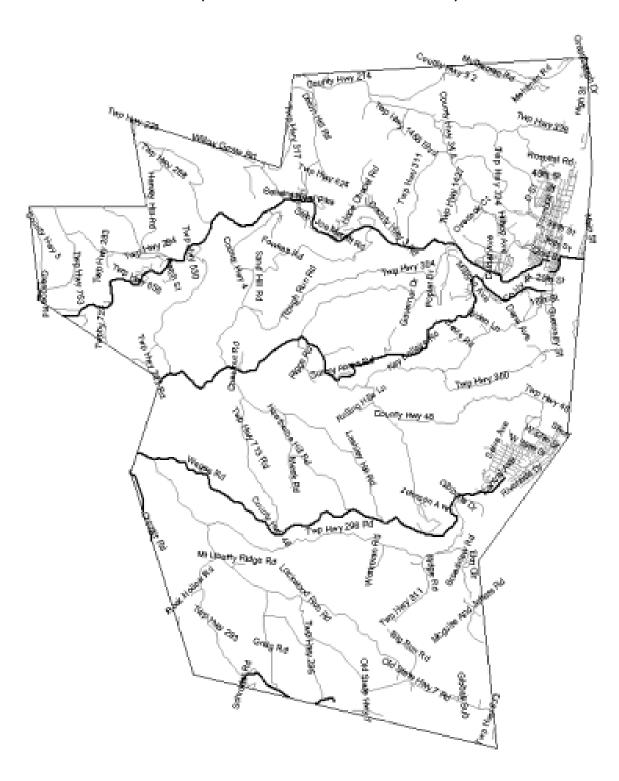
/1/



/1/ Material formerly appeared in P.U.C.O. No. 20, Part 4, Section 6, Sheet 11

# BELLAIRE (WHEELING AREA EXCHANGE ZONE VI) MAP

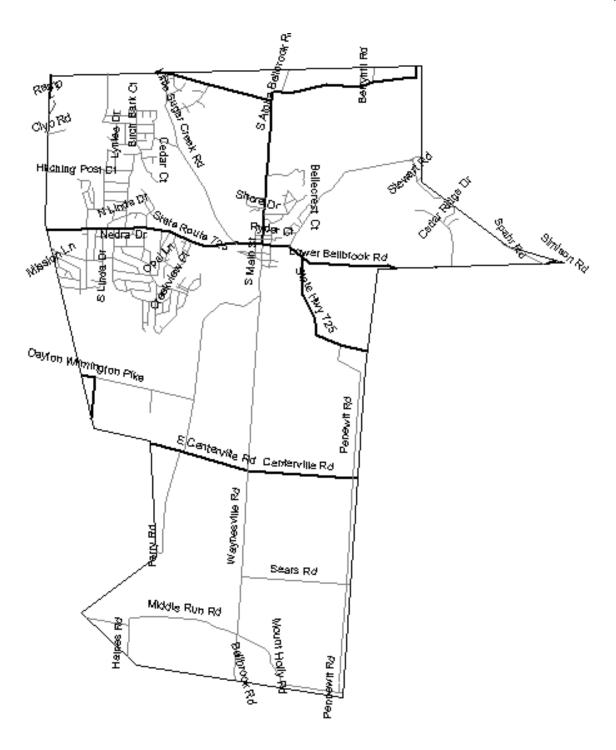
/1/



/1/ Material formerly appeared in P.U.C.O. No. 20, Part 4, Section 6, Sheet 12

### **BELLBROOK EXCHANGE AREA MAP**

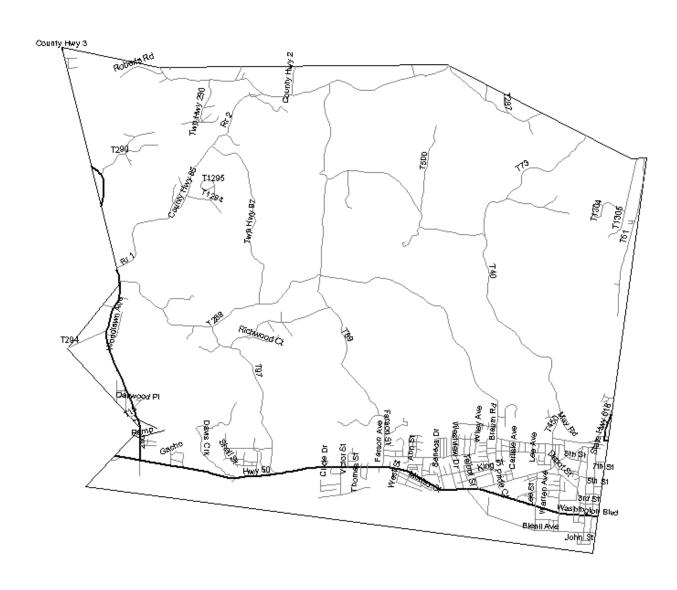
/1/



/1/ Material formerly appeared in P.U.C.O. No. 20, Part 4, Section 6, Sheet 13

### **BELPRE EXCHANGE AREA MAP**

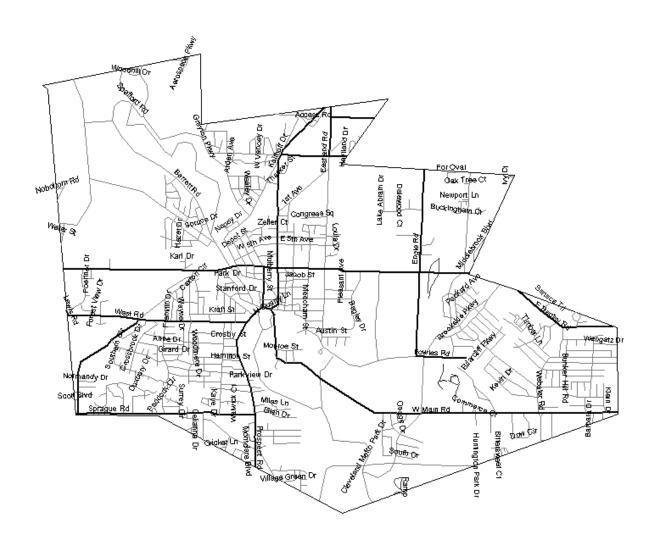
/1/



/1/ Material formerly appeared in P.U.C.O. No. 20, Part 4, Section 6, Sheet 14

### **BEREA EXCHANGE AREA MAP**

/1/



/1/ Material formerly appeared in P.U.C.O. No. 20, Part 4, Section 6, Sheet 15

#### **BETHESDA EXCHANGE AREA MAP**

/1/



/1/ Material formerly appeared in P.U.C.O. No. 20, Part 4, Section 6, Sheet 16

/1/

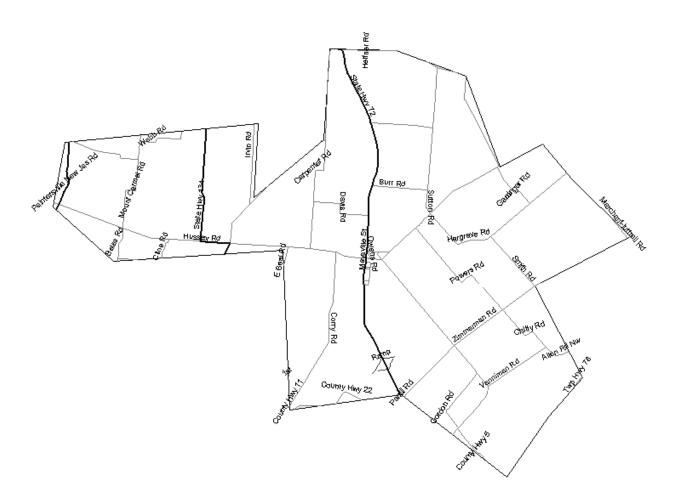
### **BLOOMINGVILLE EXCHANGE AREA MAP**

/1/ Material formerly appeared in P.U.C.O. No. 20, Part 4, Section 6, Sheet 18

Original Sheet 21

### **BOWERSVILLE EXCHANGE AREA MAP**

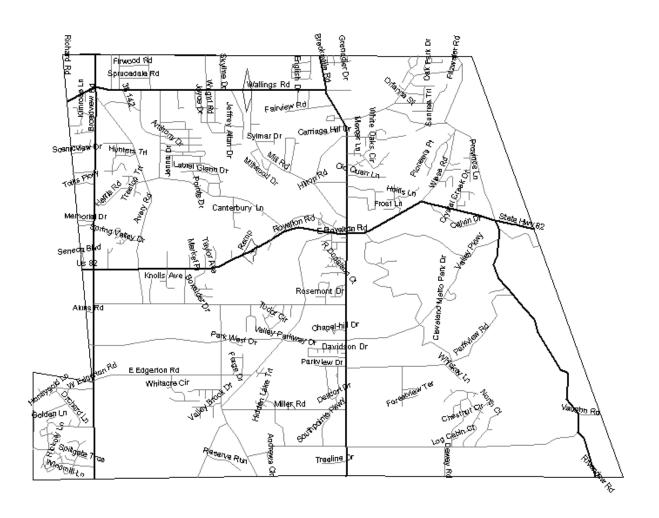
/1/



/1/ Material formerly appeared in P.U.C.O. No. 20, Part 4, Section 6, Sheet 19

#### **BRECKSVILLE EXCHANGE AREA MAP**

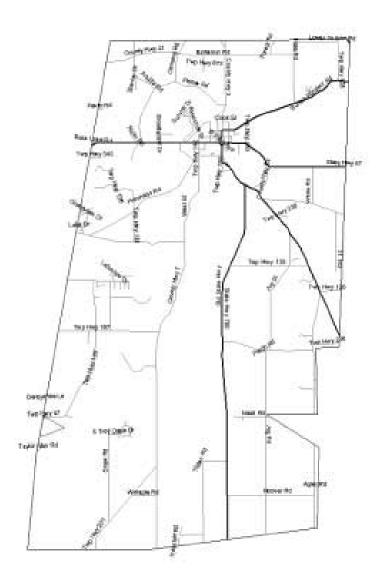
/1/



/1/ Material formerly appeared in P.U.C.O. No. 20, Part 4, Section 6, Sheet 20

# **BURTON EXCHANGE AREA MAP**

/1/



/1/ Material formerly appeared in P.U.C.O. No. 20, Part 4, Section 6, Sheet 21

/1/

# **CANAL FULTON EXCHANGE AREA MAP**

Warrier of New Police St New P

/1/ Material formerly appeared in P.U.C.O. No. 20, Part 4, Section 6, Sheet 22

### **CANAL WINCHESTER EXCHANGE AREA MAP**



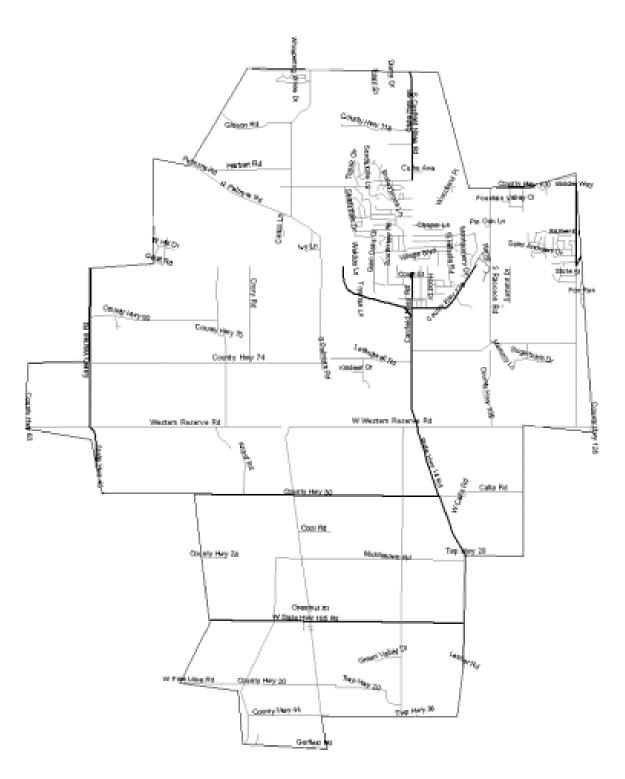
/1/ Material formerly appeared in P.U.C.O. No. 20, Part 4, Section 6, Sheet 23

ATT TN OH-15-0050 Effective: May 19, 2011

/1/

### **CANFIELD EXCHANGE AREA MAP**

/1/



/1/ Material formerly appeared in P.U.C.O. No. 20, Part 4, Section 6, Sheet 24

### **CANTON EXCHANGE AREA MAP**

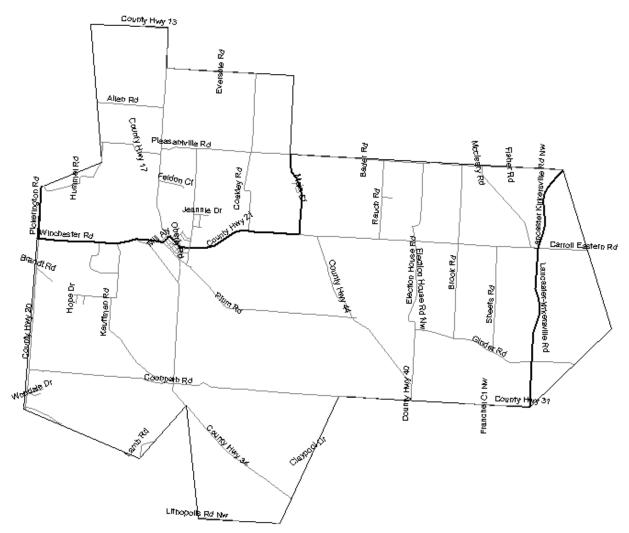
/1/



/1/ Material formerly appeared in P.U.C.O. No. 20, Part 4, Section 6, Sheet 25

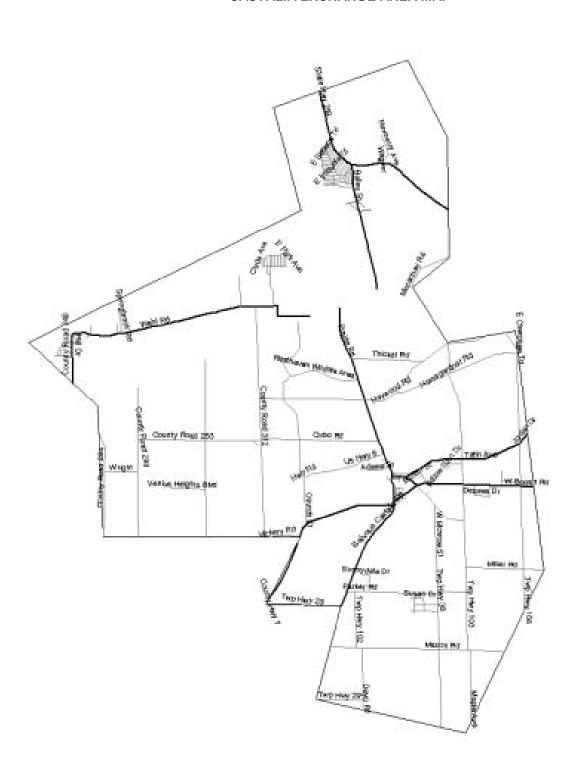
### **CARROLL EXCHANGE AREA MAP**

/1/



/1/ Material formerly appeared in P.U.C.O. No. 20, Part 4, Section 6, Sheet 26

### **CASTALIA EXCHANGE AREA MAP**



/1/ Material formerly appeared in P.U.C.O. No. 20, Part 4, Section 6, Sheet 27

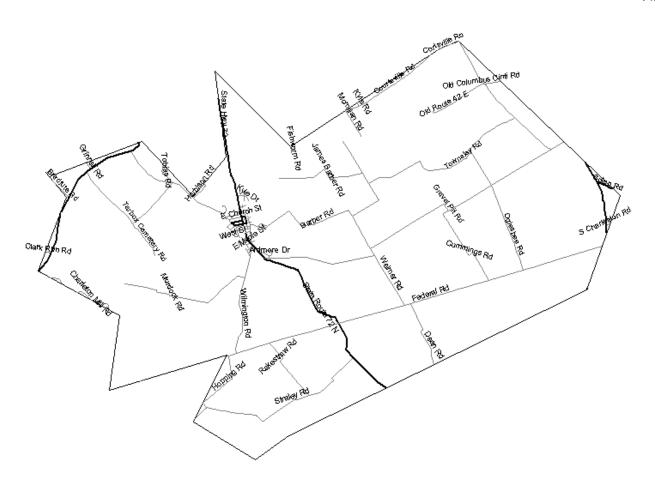
ATT TN OH-15-0050 Effective: May 19, 2011

/1/

Original Sheet 30

### **CEDARVILLE EXCHANGE AREA MAP**

/1/



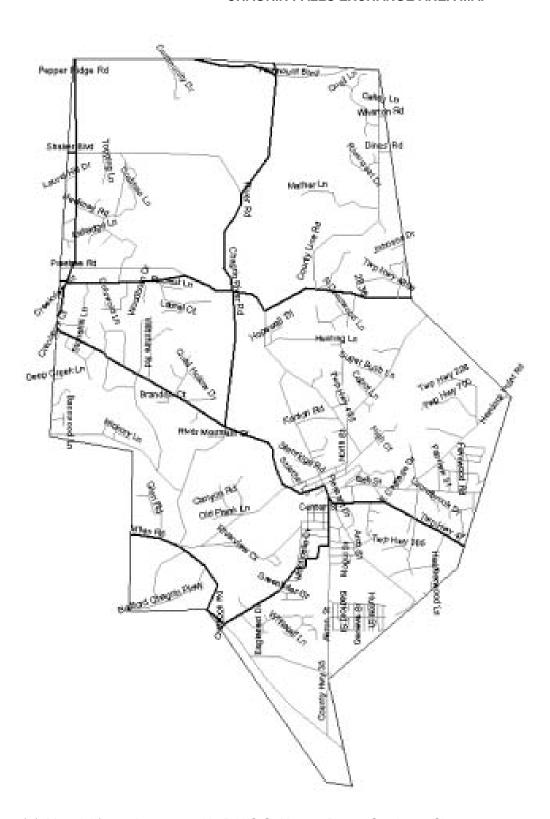
/1/ Material formerly appeared in P.U.C.O. No. 20, Part 4, Section 6, Sheet 28

### **CENTERVILLE EXCHANGE AREA MAP**



/1/ Material formerly appeared in P.U.C.O. No. 20, Part 4, Section 6, Sheet 29

#### **CHAGRIN FALLS EXCHANGE AREA MAP**



/1/ Material formerly appeared in P.U.C.O. No. 20, Part 4, Section 6, Sheet 30  $\,$ 

ATT TN OH-15-0050 Effective: May 19, 2011

/1/

/1/

### **CHESHIRE EXCHANGE AREA MAP**

Sharle Route 554

Sharle Route 554

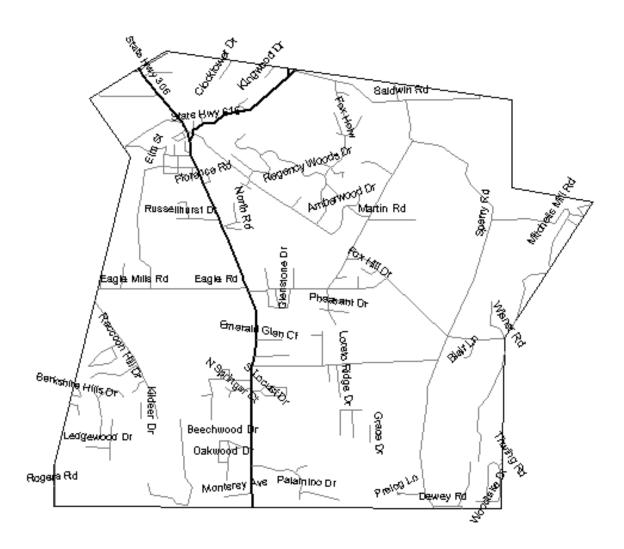
Turkey Clum Rd

Torkey Clu

/1/ Material formerly appeared in P.U.C.O. No. 20, Part 4, Section 6, Sheet 31

#### **CHESTERLAND EXCHANGE AREA MAP**

/1/



/1/ Material formerly appeared in P.U.C.O. No. 20, Part 4, Section 6, Sheet 32

/1/

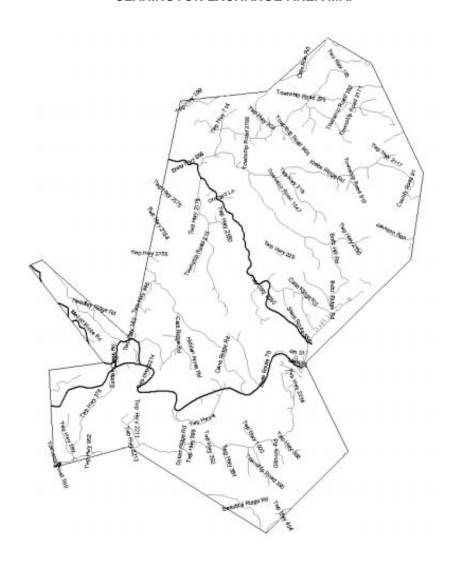
### **CHRISTIANSBURG EXCHANGE AREA MAP**



/1/ Material formerly appeared in P.U.C.O. No. 20, Part 4, Section 6, Sheet 33

# **CLARINGTON EXCHANGE AREA MAP**

/1/



/1/ Material formerly appeared in P.U.C.O. No. 20, Part 4, Section 6, Sheet 34

#### **CLEVELAND EXCHANGE AREA MAP**

/1/



/1/ Material formerly appeared in P.U.C.O. No. 20, Part 4, Section 6, Sheet 35

## **COLUMBIANA EXCHANGE AREA MAP**



/1/ Material formerly appeared in P.U.C.O. No. 20, Part 4, Section 6, Sheet 36

## **COLUMBUS EXCHANGE AREA MAP**



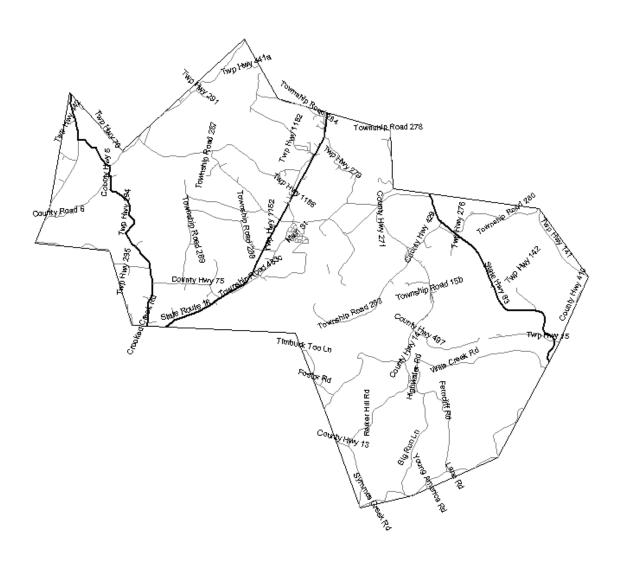
/1/ Material formerly appeared in P.U.C.O. No. 20, Part 4, Section 6, Sheet 37

ATT TN OH-15-0050 Effective: May 19, 2011

/1/

## **CONESVILLE EXCHANGE AREA MAP**

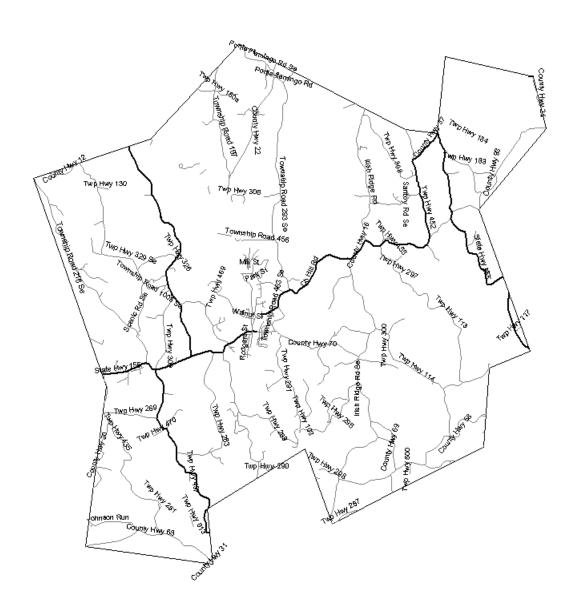
/1/



/1/ Material formerly appeared in P.U.C.O. No. 20, Part 4, Section 6, Sheet 38

## **CORNING EXCHANGE AREA MAP**

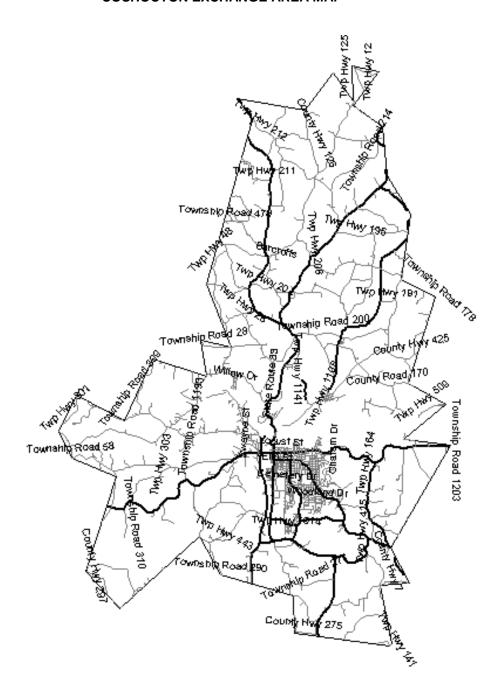
/1/



/1/ Material formerly appeared in P.U.C.O. No. 20, Part 4, Section 6, Sheet 39

## **COSHOCTON EXCHANGE AREA MAP**

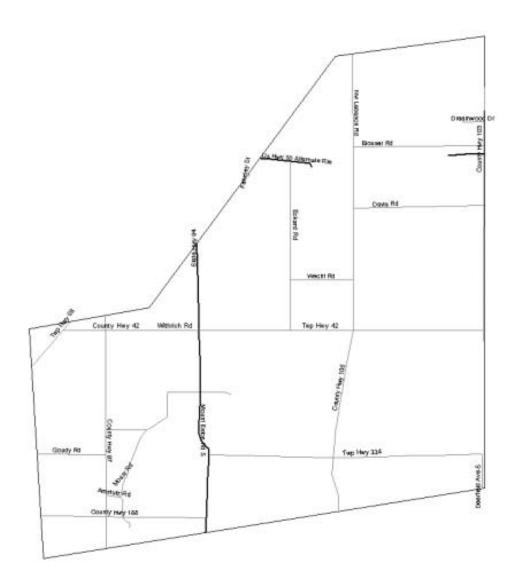
/1/



/1/ Material formerly appeared in P.U.C.O. No. 20, Part 4, Section 6, Sheet 40

## **DALTON EXCHANGE AREA MAP**

/1/



/1/ Material formerly appeared in P.U.C.O. No. 20, Part 4, Section 6, Sheet 41

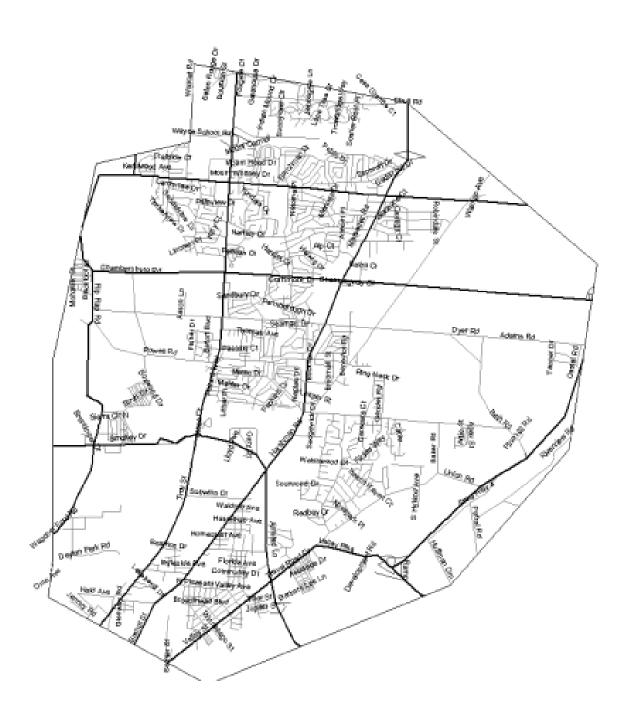
#### **DANVILLE EXCHANGE AREA MAP**

740 (Th. 764 Twp...Hwy 2*32* The HWY276 Water Callet Hill Age TWP HWy 521 |State Route 13<u>j</u> Abernathy (ABO) County Howy a Colered Harry 5 TWO LAWY 182 Distribution In dege so ş Bakalı R∂ King j 238 flavioraville TWP HWY Y Hoteway Rd įωγ407

/1/ Material formerly appeared in P.U.C.O. No. 20, Part 4, Section 6, Sheet 42

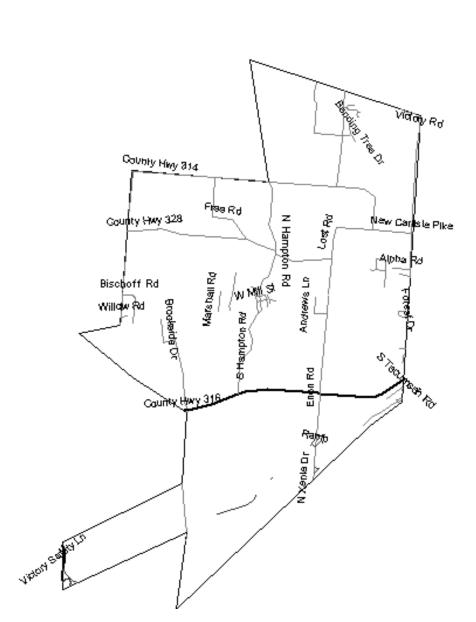
## **DAYTON EXCHANGE AREA MAP**

/1/



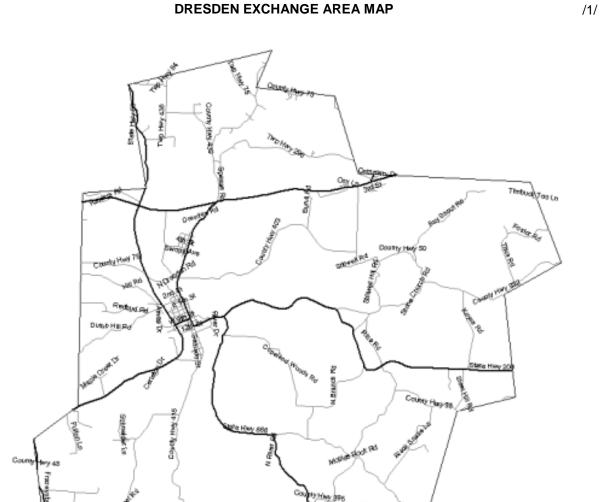
/1/ Material formerly appeared in P.U.C.O. No. 20, Part 4, Section 6, Sheet 43

## **DONNELSVILLE EXCHANGE AREA MAP**



/1/ Material formerly appeared in P.U.C.O. No. 20, Part 4, Section 6, Sheet 44

## **DRESDEN EXCHANGE AREA MAP**



/1/ Material formerly appeared in P.U.C.O. No. 20, Part 4, Section 6, Sheet 45

## **DUBLIN EXCHANGE AREA MAP**

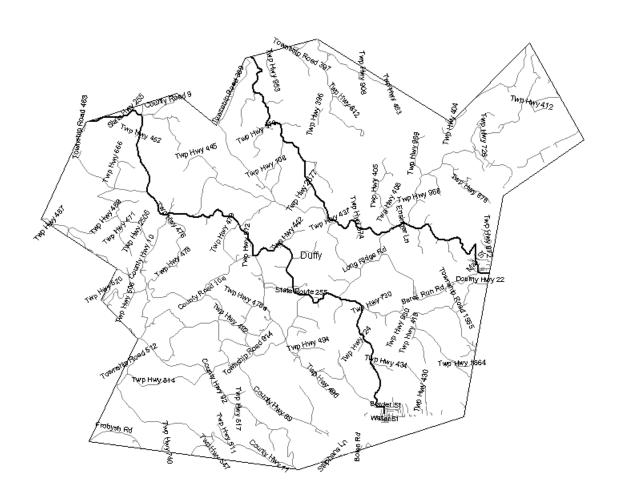
/1/



/1/ Material formerly appeared in P.U.C.O. No. 20, Part 4, Section 6, Sheet 46

## **DUFFY EXCHANGE AREA MAP**

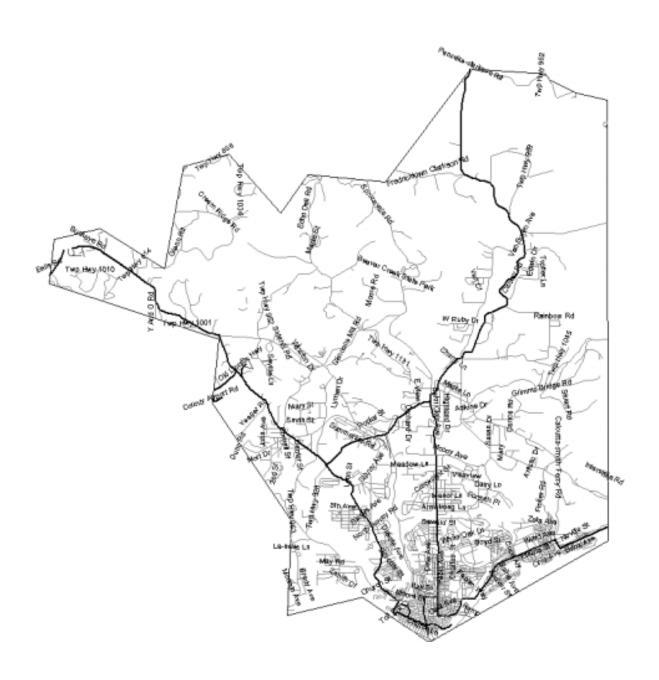
/1/



/1/ Material formerly appeared in P.U.C.O. No. 20, Part 4, Section 6, Sheet 47

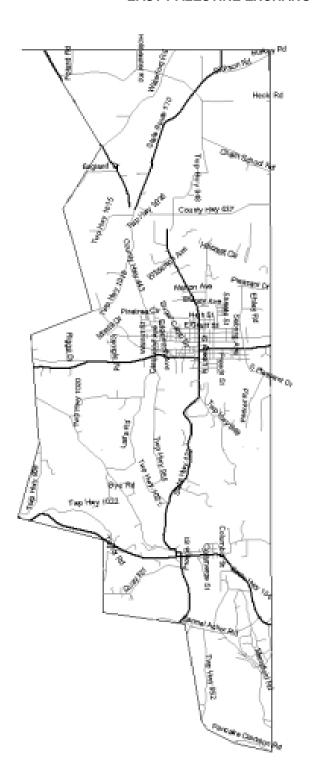
# **EAST LIVERPOOL EXCHANGE AREA MAP**

/1/



/1/ Material formerly appeared in P.U.C.O. No. 20, Part 4, Section 6, Sheet 48

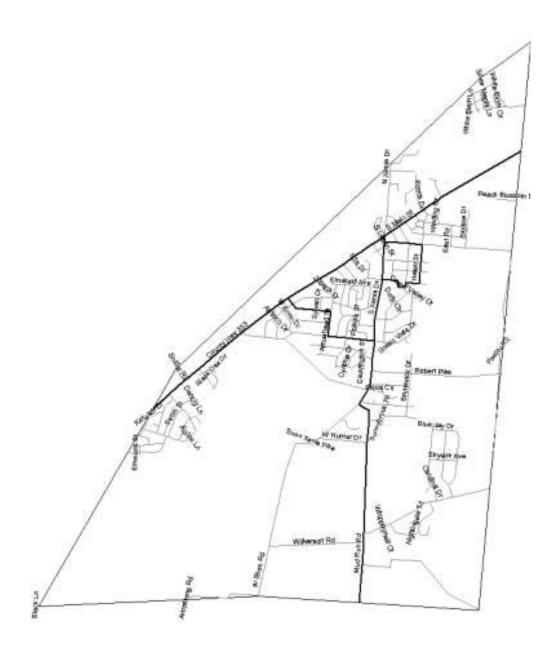
# **EAST PALESTINE EXCHANGE AREA MAP**



/1/ Material formerly appeared in P.U.C.O. No. 20, Part 4, Section 6, Sheet 49

## **ENON EXCHANGE AREA MAP**

/1/



/1/ Material formerly appeared in P.U.C.O. No. 20, Part 4, Section 6, Sheet 50

## **FAIRBORN EXCHANGE AREA MAP**

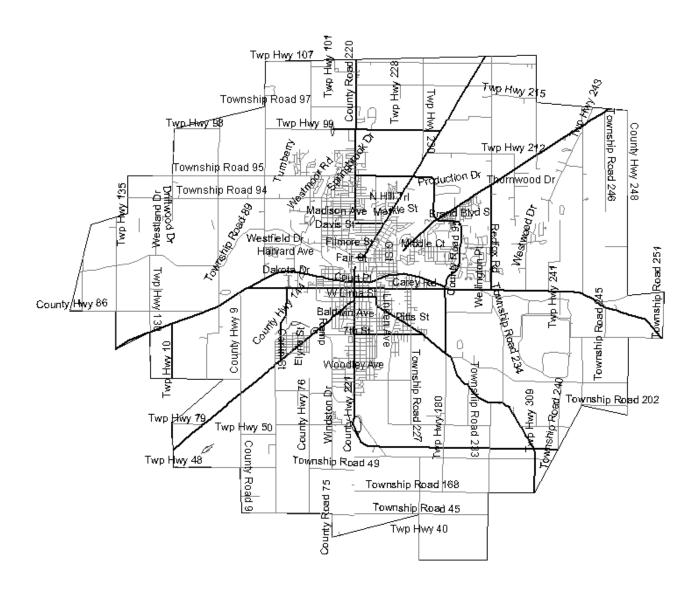
/1/



/1/ Material formerly appeared in P.U.C.O. No. 20, Part 4, Section 6, Sheet 51

#### FINDLAY EXCHANGE AREA MAP

/1/



/1/ Material formerly appeared in P.U.C.O. No. 20, Part 4, Section 6, Sheet 52

## FLETCHER-LENA EXCHANGE AREA MAP



/1/ Material formerly appeared in P.U.C.O. No. 20, Part 4, Section 6, Sheet 53

## **FOSTORIA EXCHANGE AREA MAP**

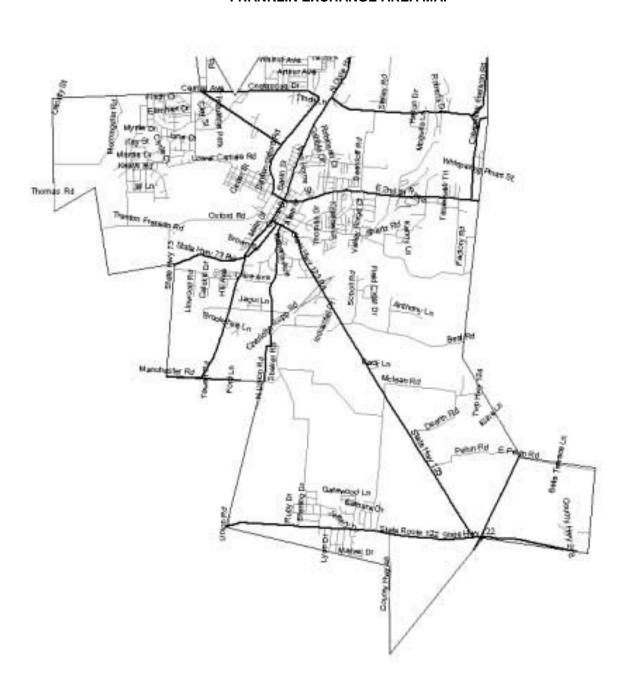
Cole Rd

A Cole Rd

A

/1/ Material formerly appeared in P.U.C.O. No. 20, Part 4, Section 6, Sheet 54

## FRANKLIN EXCHANGE AREA MAP



/1/ Material formerly appeared in P.U.C.O. No. 20, Part 4, Section 6, Sheet 55

#### FREMONT EXCHANGE AREA MAP

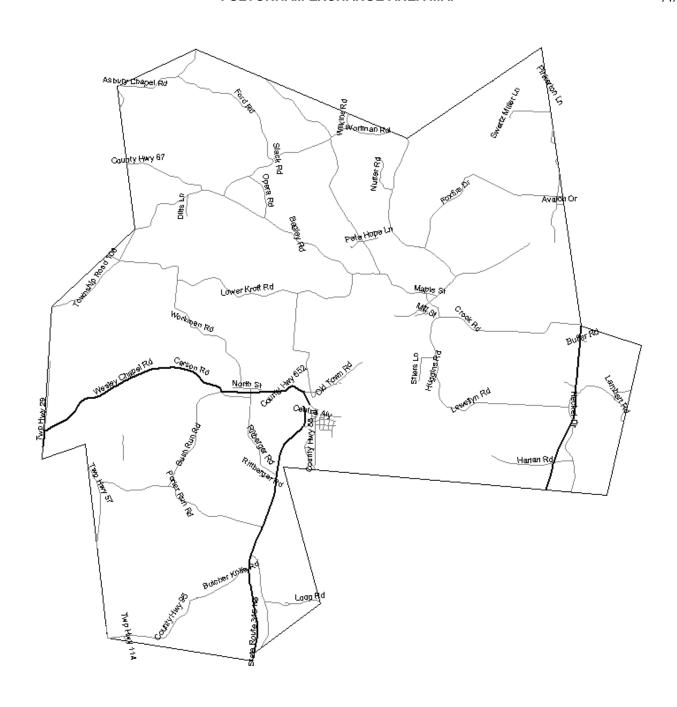
/1/



/1/ Material formerly appeared in P.U.C.O. No. 20, Part 4, Section 6, Sheet 56

## **FULTONHAM EXCHANGE AREA MAP**

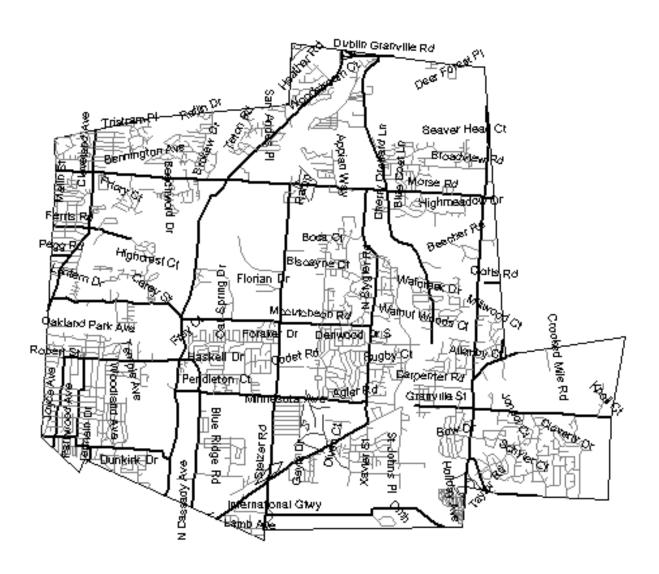
/1/



/1/ Material formerly appeared in P.U.C.O. No. 20, Part 4, Section 6, Sheet 57

#### **GAHANNA EXCHANGE AREA MAP**

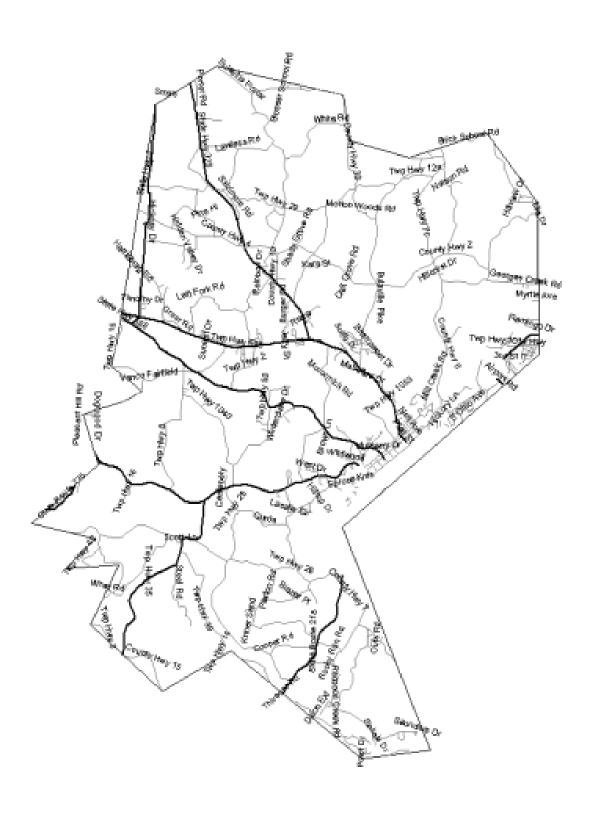
/1/



/1/ Material formerly appeared in P.U.C.O. No. 20, Part 4, Section 6, Sheet 58

## **GALLIPOLIS EXCHANGE AREA MAP**

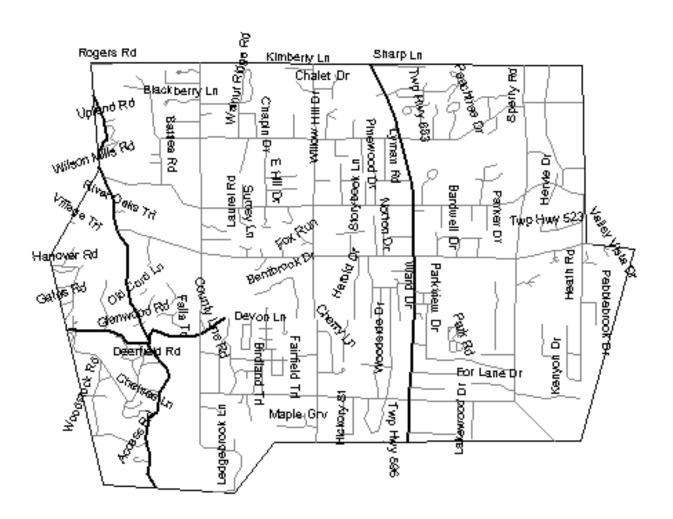
/1/



/1/ Material formerly appeared in P.U.C.O. No. 20, Part 4, Section 6, Sheet 59

#### **GATES MILLS EXCHANGE AREA MAP**

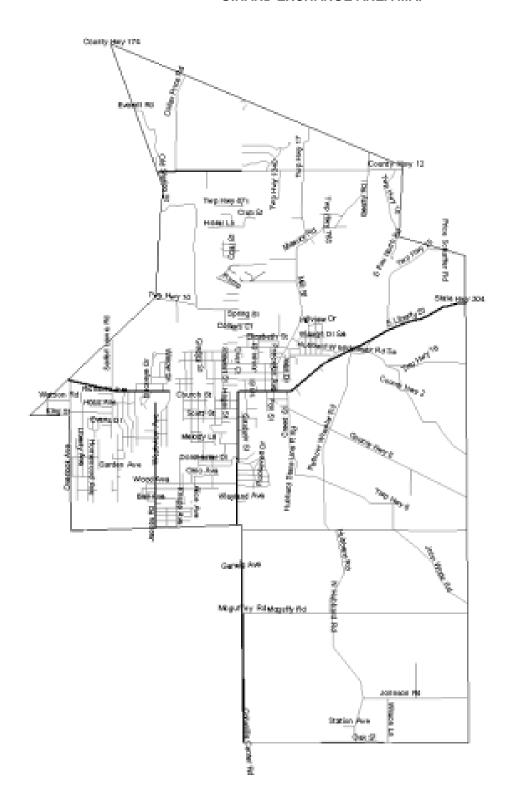
/1/



/1/ Material formerly appeared in P.U.C.O. No. 20, Part 4, Section 6, Sheet 60

## **GIRARD EXCHANGE AREA MAP**

/1/



/1/ Material formerly appeared in P.U.C.O. No. 20, Part 4, Section 6, Sheet 61

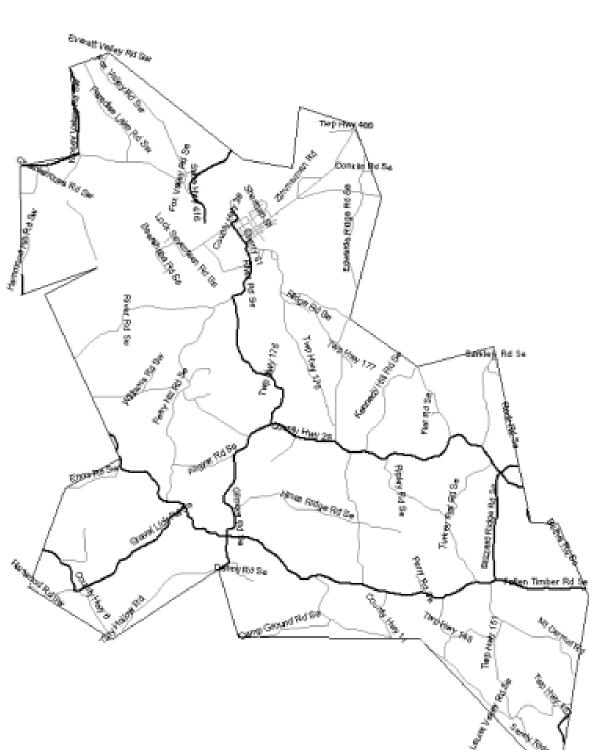
## **GLENFORD EXCHANGE AREA MAP**

/1/



/1/ Material formerly appeared in P.U.C.O. No. 20, Part 4, Section 6, Sheet 62

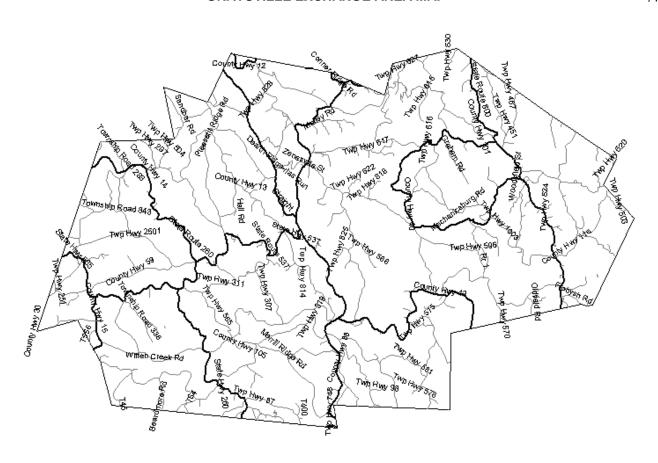
## **GNADENHUTTEN EXCHANGE AREA MAP**



/1/ Material formerly appeared in P.U.C.O. No. 20, Part 4, Section 6, Sheet 63

## **GRAYSVILLE EXCHANGE AREA MAP**

/1/



/1/ Material formerly appeared in P.U.C.O. No. 20, Part 4, Section 6, Sheet 64

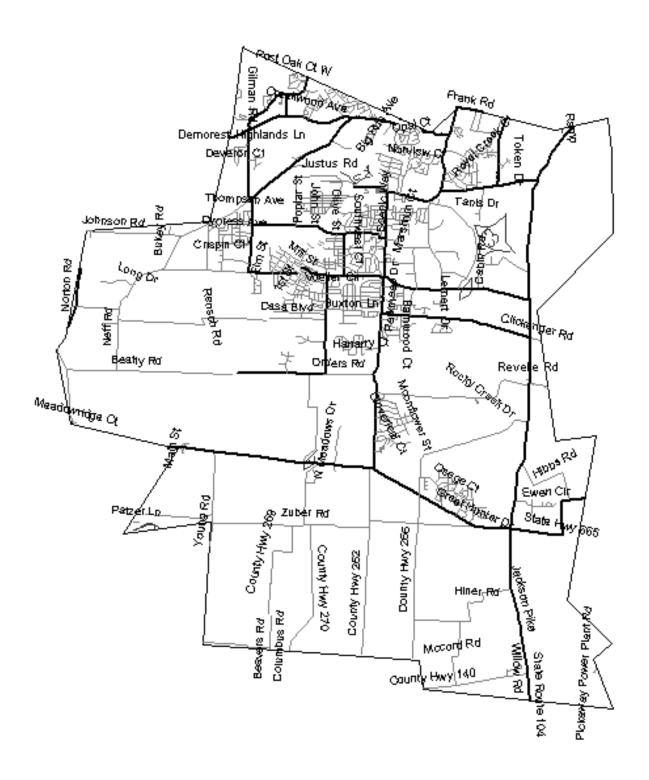
## **GREENSBURG EXCHANGE AREA MAP**

E Turkestror Laky flid

/1/ Material formerly appeared in P.U.C.O. No. 20, Part 4, Section 6, Sheet 65

#### **GROVE CITY EXCHANGE AREA MAP**

/1/



/1/ Material formerly appeared in P.U.C.O. No. 20, Part 4, Section 6, Sheet 66

PART 4 - Exchange Access Services SECTION 6 - Exchange Maps and Boundary Descriptions Original Sheet 69

## **GROVEPORT EXCHANGE AREA MAP**

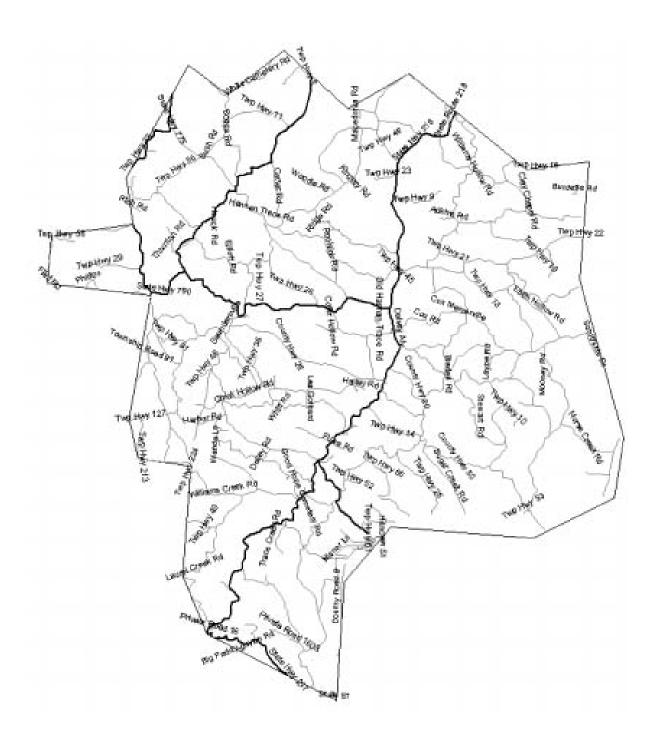
/1, 2/

/1/ Refer to Columbus Exchange on Sheet 37

/2/ Material formerly appeared in P.U.C.O. No. 20, Part 4, Section 6, Sheet 67

#### **GUYAN EXCHANGE AREA MAP**

/1/



/1/ Material formerly appeared in P.U.C.O. No. 20, Part 4, Section 6, Sheet 68

## HARRISBURG EXCHANGE AREA MAP

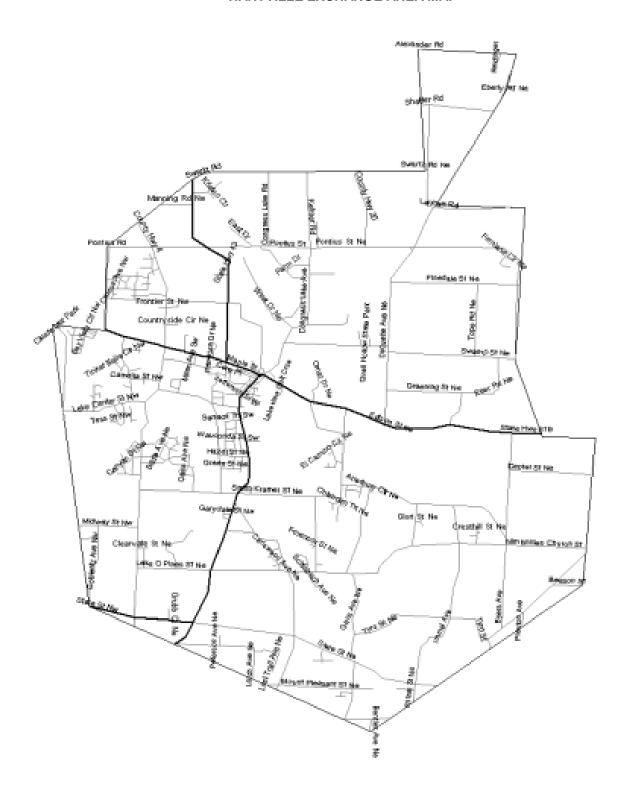
County New 280 Dantot RD

April 19 Dantot RD

/1/ Material formerly appeared in P.U.C.O. No. 20, Part 4, Section 6, Sheet 69

## HARTVILLE EXCHANGE AREA MAP

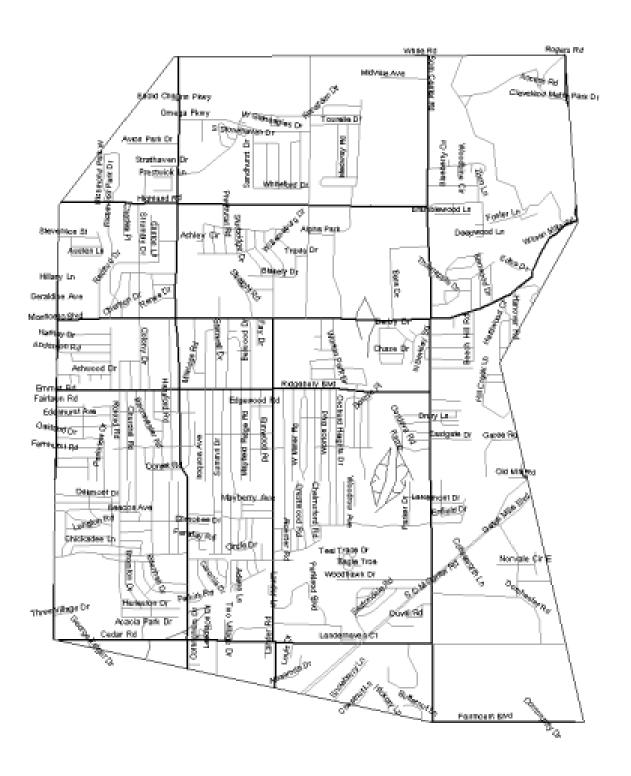
/1/



/1/ Material formerly appeared in P.U.C.O. No. 20, Part 4, Section 6, Sheet 70

#### HILLCREST EXCHANGE AREA MAP

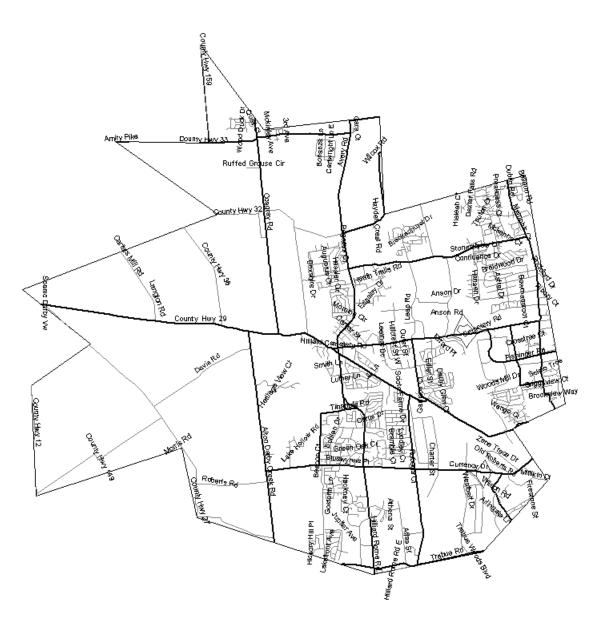
/1/



/1/ Material formerly appeared in P.U.C.O. No. 20, Part 4, Section 6, Sheet 71

## **HILLIARD EXCHANGE AREA MAP**

/1/



/1/ Material formerly appeared in P.U.C.O. No. 20, Part 4, Section 6, Sheet 72

## **HILLSBORO EXCHANGE AREA MAP**

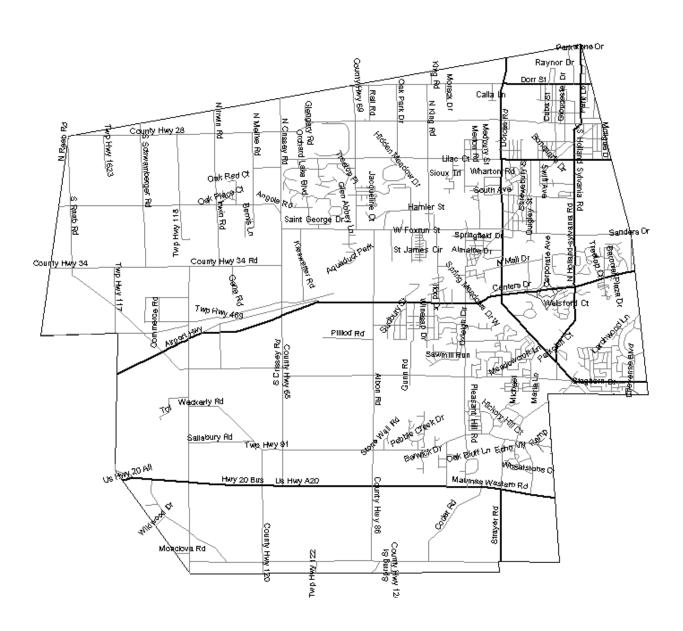
/1/



/1/ Material formerly appeared in P.U.C.O. No. 20, Part 4, Section 6, Sheet 73

#### **HOLLAND EXCHANGE AREA MAP**

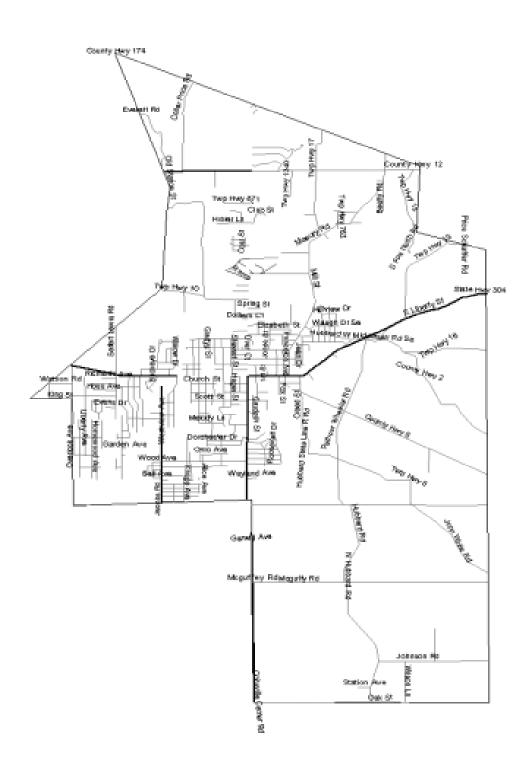
/1/



/1/ Material formerly appeared in P.U.C.O. No. 20, Part 4, Section 6, Sheet 74

## **HUBBARD EXCHANGE AREA MAP**

/1/



/1/ Material formerly appeared in P.U.C.O. No. 20, Part 4, Section 6, Sheet 75

#### **INDEPENDENCE EXCHANGE AREA MAP**

/1/



/1/ Material formerly appeared in P.U.C.O. No. 20, Part 4, Section 6, Sheet 76

## **IRONTON EXCHANGE AREA MAP**

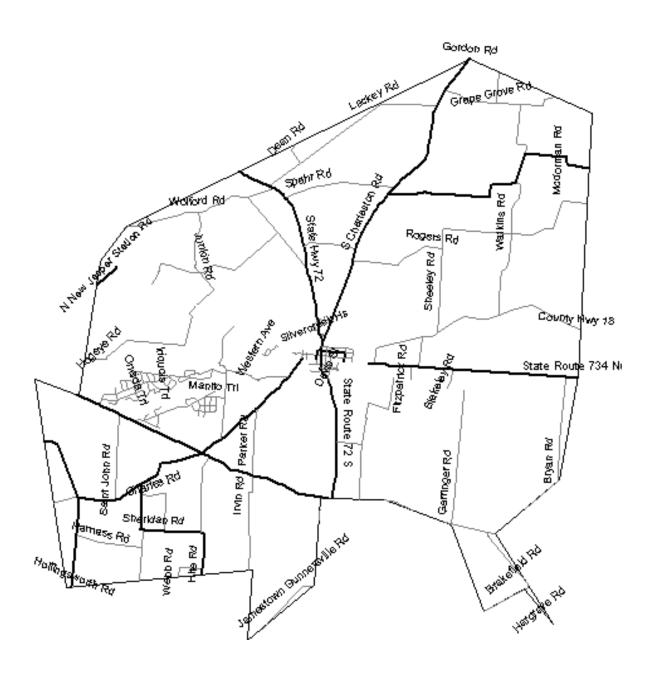
/1/



/1/ Material formerly appeared in P.U.C.O. No. 20, Part 4, Section 6, Sheet 77

#### **JAMESTON EXCHANGE AREA MAP**

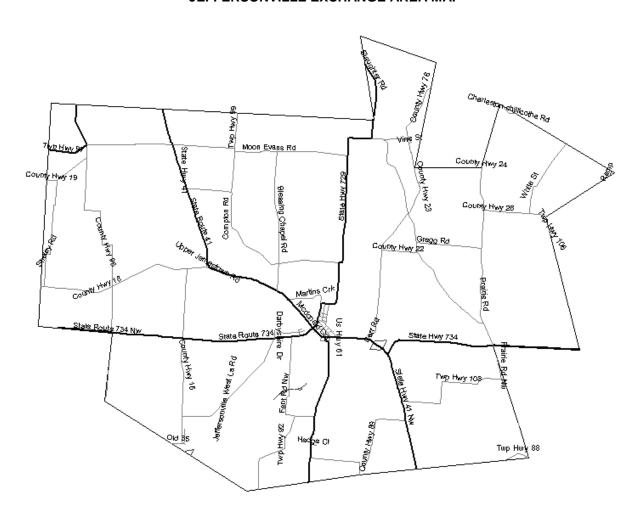
/1/



/1/ Material formerly appeared in P.U.C.O. No. 20, Part 4, Section 6, Sheet 78

## JEFFERSONVILLE EXCHANGE AREA MAP

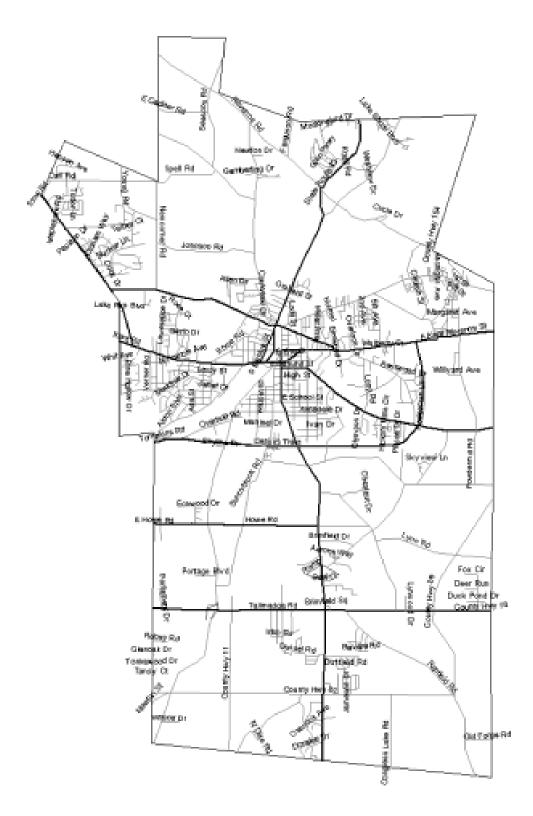
/1/



/1/ Material formerly appeared in P.U.C.O. No. 20, Part 4, Section 6, Sheet 79

#### **KENT EXCHANGE AREA MAP**

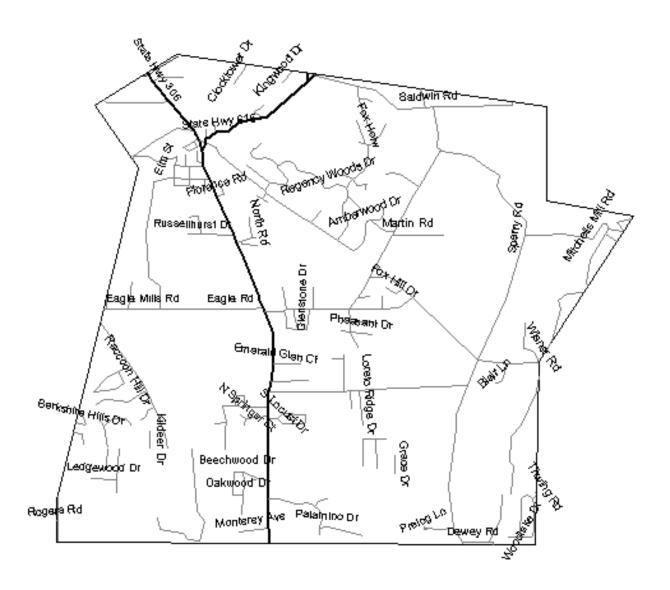
/1/



/1/ Material formerly appeared in P.U.C.O. No. 20, Part 4, Section 6, Sheet 80

#### **KIRTLAND EXCHANGE AREA MAP**

/1/



/1/ Material formerly appeared in P.U.C.O. No. 20, Part 4, Section 6, Sheet 81

#### LANCASTER EXCHANGE AREA MAP

/1/



/1/ Material formerly appeared in P.U.C.O. No. 20, Part 4, Section 6, Sheet 83

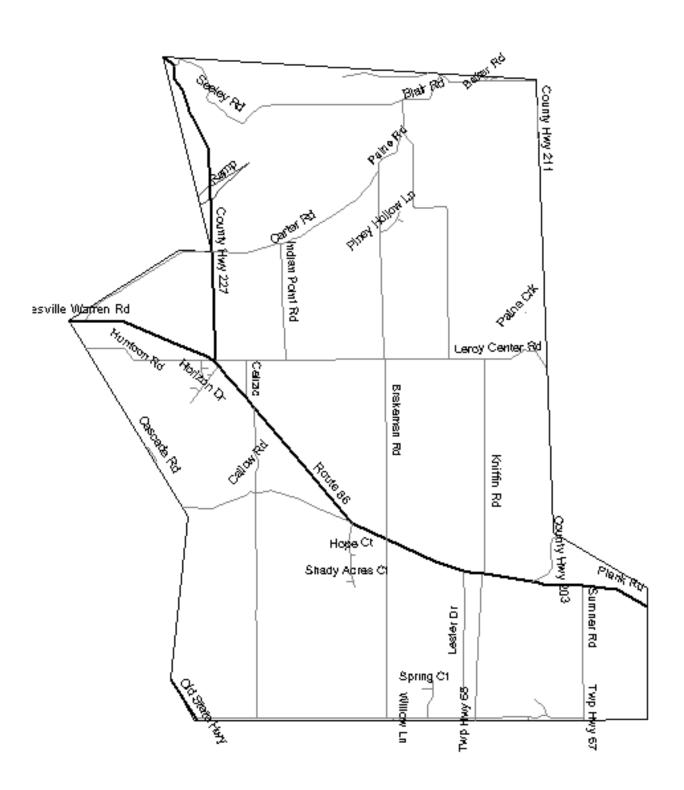
## LEETONIA EXCHANGE AREA MAP



/1/ Material formerly appeared in P.U.C.O. No. 20, Part 4, Section 6, Sheet 83

#### **LEROY EXCHANGE AREA MAP**

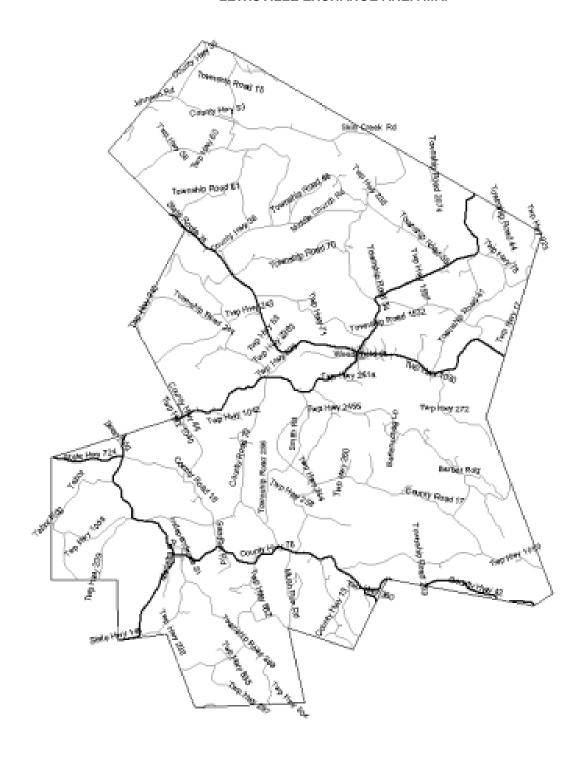
/1/



/1/ Material formerly appeared in P.U.C.O. No. 20, Part 4, Section 6, Sheet 84

## LEWISVILLE EXCHANGE AREA MAP

/1/



/1/ Material formerly appeared in P.U.C.O. No. 20, Part 4, Section 6, Sheet 85

## LINDSEY EXCHANGE AREA MAP

County Road 127

Design Rd

County Road 127

County Road 127

Design Rd

County Road 127

Road

Road

Road

Road

Road

Road

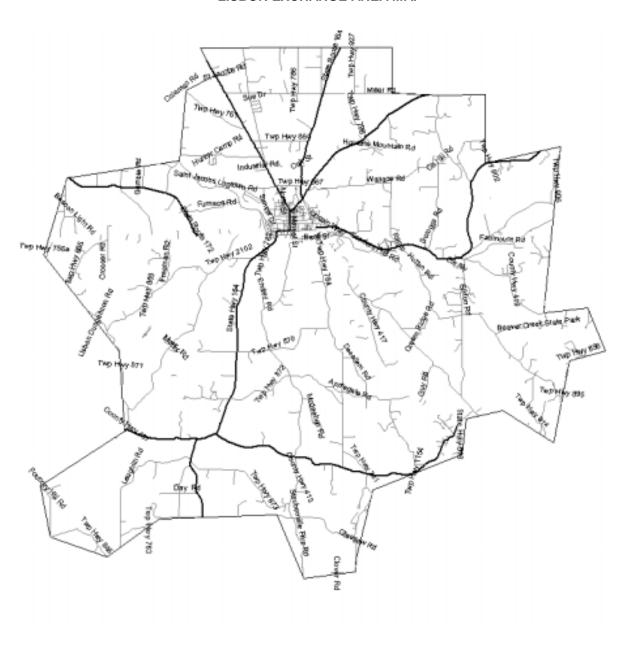
Road

Road

/1/ Material formerly appeared in P.U.C.O. No. 20, Part 4, Section 6, Sheet 86

# LISBON EXCHANGE AREA MAP

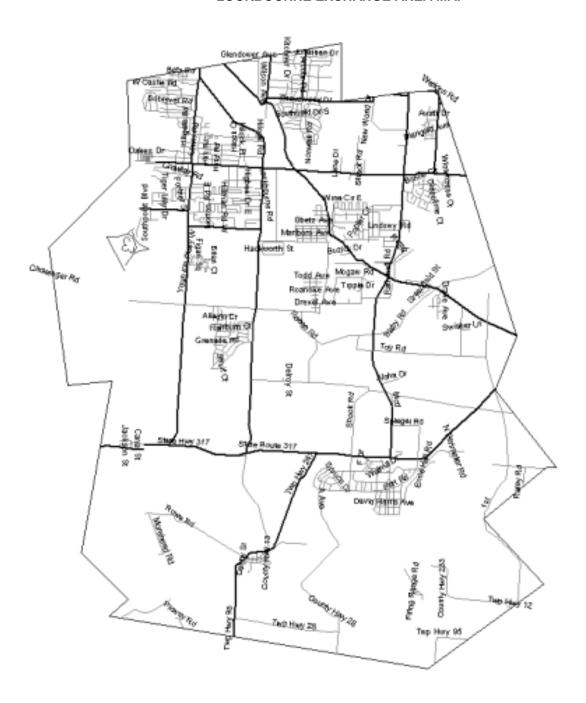
/1/



/1/ Material formerly appeared in P.U.C.O. No. 20, Part 4, Section 6, Sheet 87

## **LOCKBOURNE EXCHANGE AREA MAP**

/1/



/1/ Material formerly appeared in P.U.C.O. No. 20, Part 4, Section 6, Sheet 88

## **LONDON EXCHANGE AREA MAP**



/1/ Material formerly appeared in P.U.C.O. No. 20, Part 4, Section 6, Sheet 89

## **LOUISVILLE EXCHANGE AREA MAP**



/1/ Material formerly appeared in P.U.C.O. No. 20, Part 4, Section 6, Sheet 90

ATT TN OH-15-0050 Effective: May 19, 2011

/1/

## **LOWELLVILLE EXCHANGE AREA MAP**

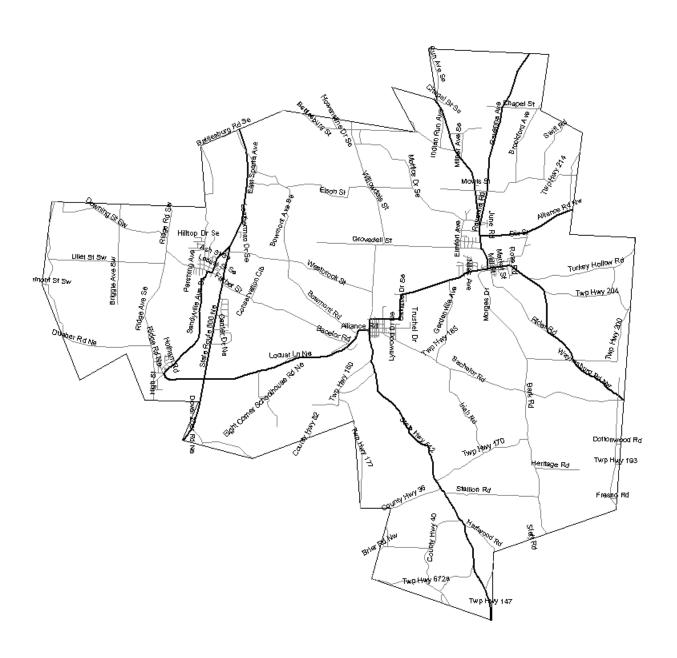
/1/



/1/ Material formerly appeared in P.U.C.O. No. 20, Part 4, Section 6, Sheet 91

## **MAGNOLIA-WAYNESBURG EXCHANGE AREA MAP**

/1/



/1/ Material formerly appeared in P.U.C.O. No. 20, Part 4, Section 6, Sheet 92

#### **MANCHESTER EXCHANGE AREA MAP**

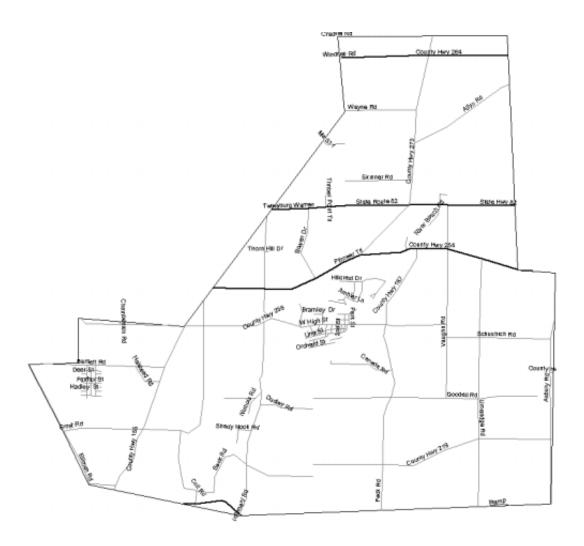
Vandgerhoof Rd

Of States Rd

/1/ Material formerly appeared in P.U.C.O. No. 20, Part 4, Section 6, Sheet 93

## **MANTUA EXCHANGE AREA MAP**

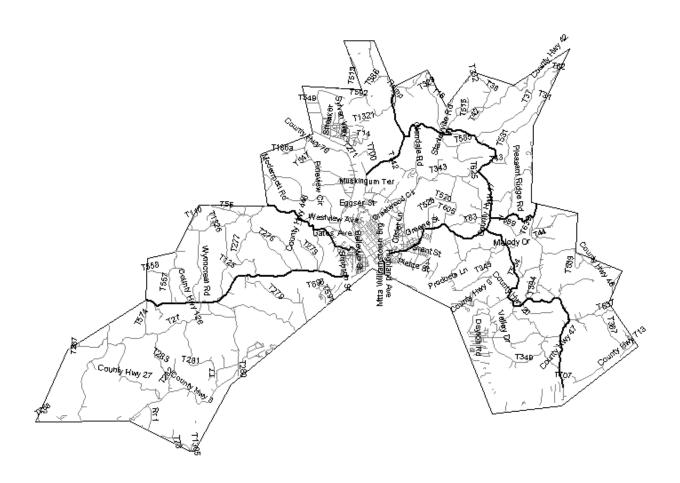
/1/



/1/ Material formerly appeared in P.U.C.O. No. 20, Part 4, Section 6, Sheet 94

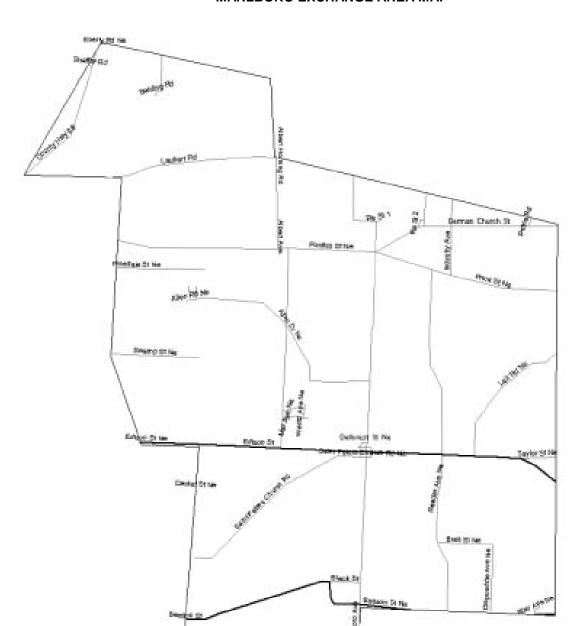
## **MARIETTA EXCHANGE AREA MAP**

/1/



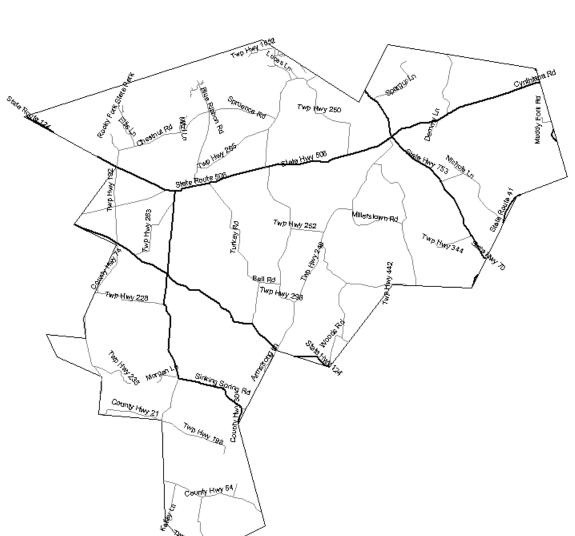
/1/ Material formerly appeared in P.U.C.O. No. 20, Part 4, Section 6, Sheet 95

## MARLBORO EXCHANGE AREA MAP



/1/ Material formerly appeared in P.U.C.O. No. 20, Part 4, Section 6, Sheet 96

## **MARSHALL EXCHANGE AREA MAP**



/1/ Material formerly appeared in P.U.C.O. No. 20, Part 4, Section 6, Sheet 97

# MARTINS FERRY-BRIDGEPORT EXCHANGE AREA MAP

/1/



/1/ Material formerly appeared in P.U.C.O. No. 20, Part 4, Section 6, Sheet 98

## **MASSILLON EXCHANGE AREA MAP**

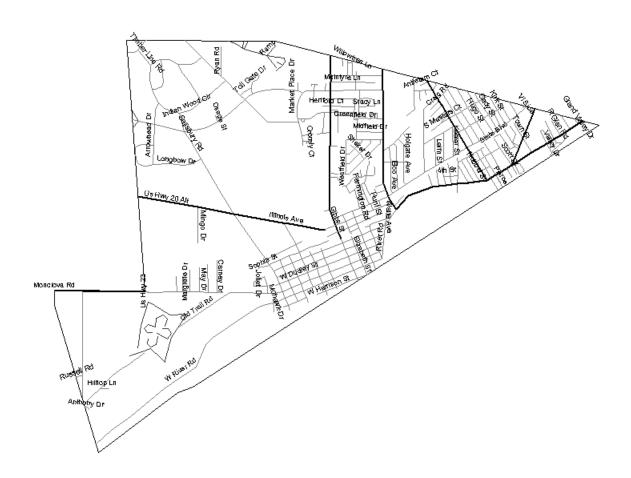
/1/



/1/ Material formerly appeared in P.U.C.O. No. 20, Part 4, Section 6, Sheet 99

## **MAUMEE EXCHANGE AREA MAP**

/1/



/1/ Material formerly appeared in P.U.C.O. No. 20, Part 4, Section 6, Sheet 100

## **MEDWAY EXCHANGE AREA MAP**

Palmer Rd

/1/ Material formerly appeared in P.U.C.O. No. 20, Part 4, Section 6, Sheet 101

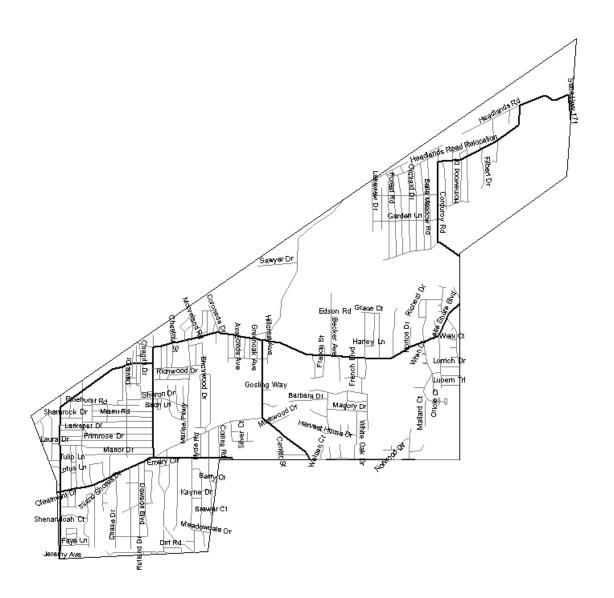
## **MENTOR EXCHANGE AREA MAP**

/1/



/1/ Material formerly appeared in P.U.C.O. No. 20, Part 4, Section 6, Sheet 102

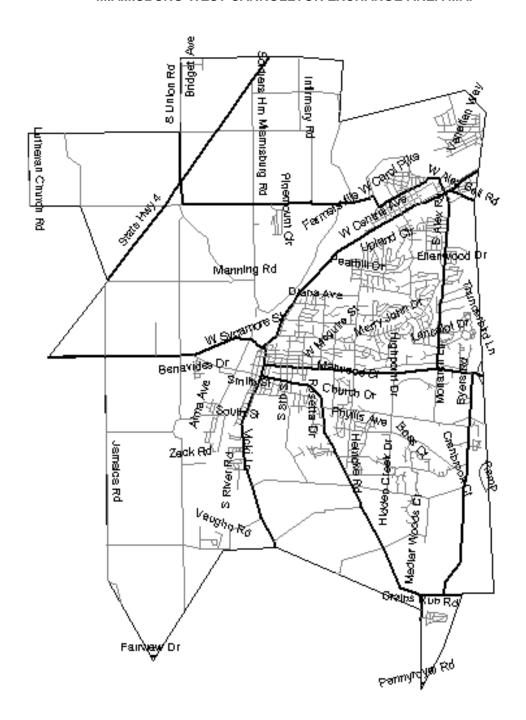
## MENTOR ON THE LAKE EXCHANGE AREA MAP



/1/ Material formerly appeared in P.U.C.O. No. 20, Part 4, Section 6, Sheet 102.1

## MIAMISBURG-WEST CARROLLTON EXCHANGE AREA MAP

/1/



/1/ Material formerly appeared in P.U.C.O. No. 20, Part 4, Section 6, Sheet 103

## **MIDDLETOWN EXCHANGE AREA MAP**

Shekes Rd

Browns Rb

Grant Cories to Sol S Circles to So

/1/ Material formerly appeared in P.U.C.O. No. 20, Part 4, Section 6, Sheet 104

## MILLEDGEVILLE EXCHANGE AREA MAP

State Route 734 No

/1/ Material formerly appeared in P.U.C.O. No. 20, Part 4, Section 6, Sheet 105

Original Sheet 109

/1/

# MINGO JUNCTION EXCHANGE AREA MAP

/1/ Material formerly appeared in P.U.C.O. No. 20, Part 4, Section 6, Sheet 106

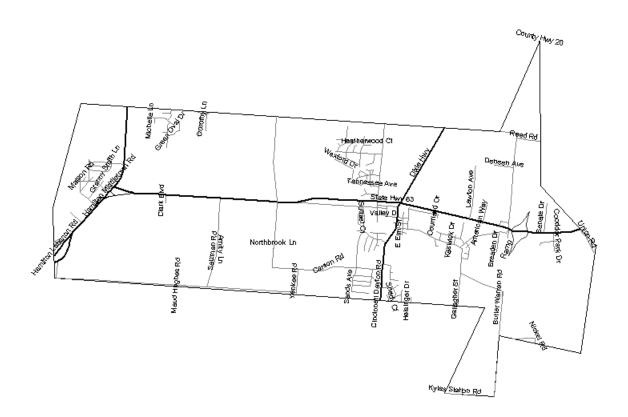
/1/

# **MOGADORE EXCHANGE AREA MAP**

/1/ Material formerly appeared in P.U.C.O. No. 20, Part 4, Section 6, Sheet 107

# **MONROE EXCHANGE AREA MAP**

/1/



/1/ Material formerly appeared in P.U.C.O. No. 20, Part 4, Section 6, Sheet 108

Original Sheet 112

/1/

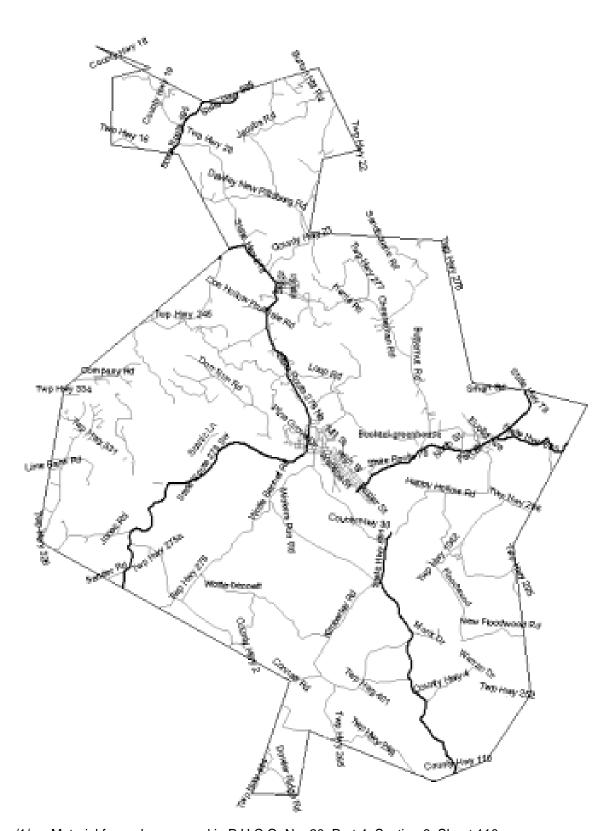
# **MONTROSE EXCHANGE AREA MAP**



/1/ Material formerly appeared in P.U.C.O. No. 20, Part 4, Section 6, Sheet 109

# **MURRAY CITY EXCHANGE AREA MAP**

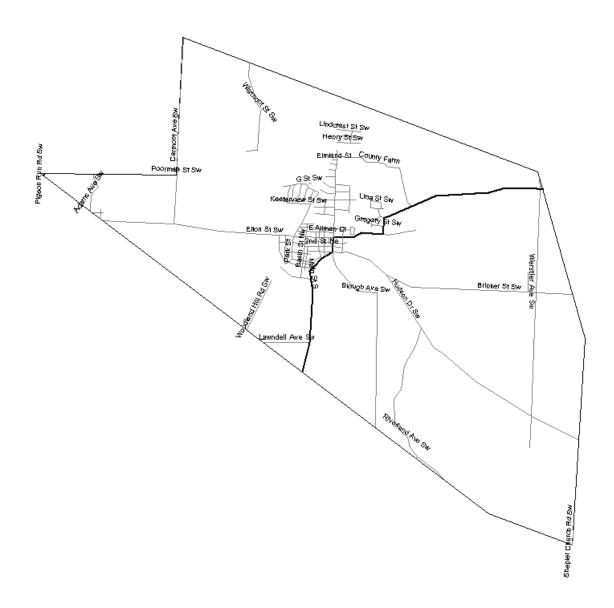
/1/



/1/ Material formerly appeared in P.U.C.O. No. 20, Part 4, Section 6, Sheet 110

# **NAVARRE EXCHANGE AREA MAP**

/1/



/1/ Material formerly appeared in P.U.C.O. No. 20, Part 4, Section 6, Sheet 111

# **NELSONVILLE EXCHANGE AREA MAP**

Company for

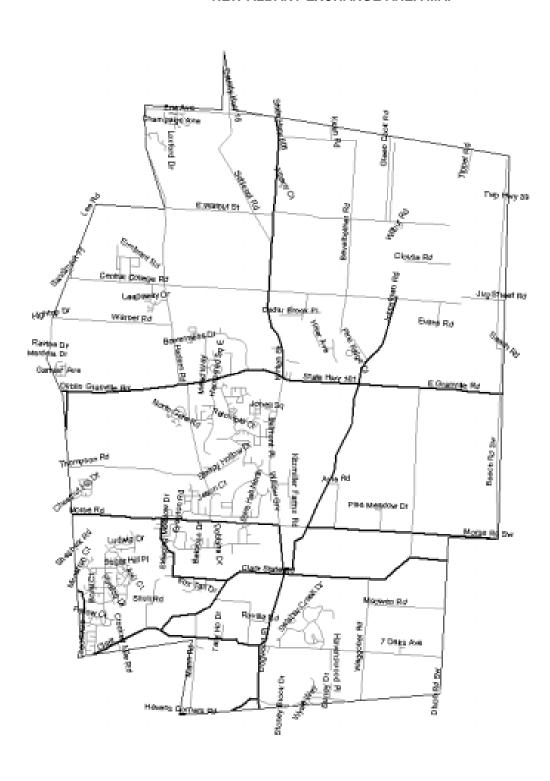
/1/ Material formerly appeared in P.U.C.O. No. 20, Part 4, Section 6, Sheet 112

ATT TN OH-15-0050 Effective: May 19, 2011

/1/

# **NEW ALBANY EXCHANGE AREA MAP**

/1/



/1/ Material formerly appeared in P.U.C.O. No. 20, Part 4, Section 6, Sheet 113

# **NEW CARLISLE EXCHANGE AREA MAP**

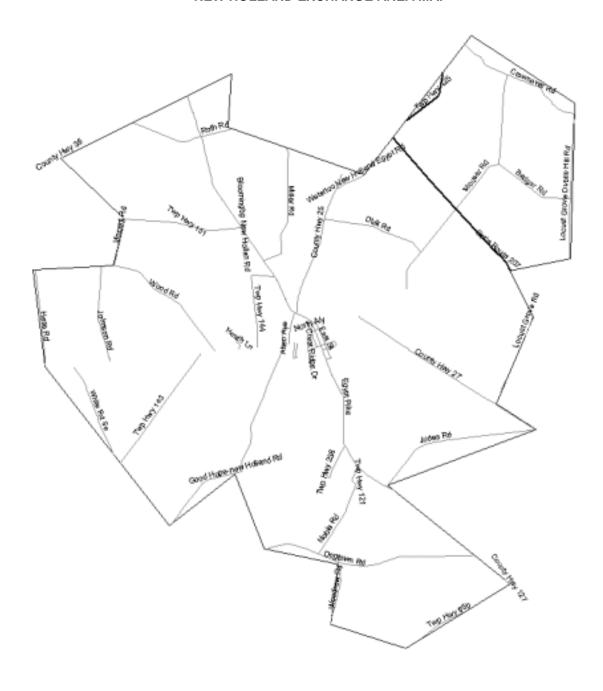
/1/



/1/ Material formerly appeared in P.U.C.O. No. 20, Part 4, Section 6, Sheet 114

# **NEW HOLLAND EXCHANGE AREA MAP**

/1/



/1/ Material formerly appeared in P.U.C.O. No. 20, Part 4, Section 6, Sheet 115

/1/

## **NEW LEXINGTON EXCHANGE AREA MAP**

Township Coad 212 No.

The hard of the state of the state

/1/ Material formerly appeared in P.U.C.O. No. 20, Part 4, Section 6, Sheet 116

Original Sheet 120

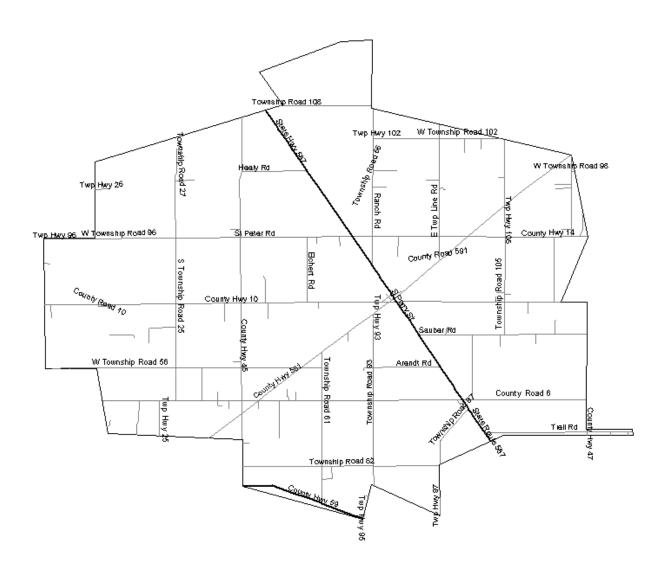
/1/

# **NEW MATAMORAS EXCHANGE AREA MAP**

/1/ Material formerly appeared in P.U.C.O. No. 20, Part 4, Section 6, Sheet 117

# **NEW RIEGEL EXCHANGE AREA MAP**

/1/



/1/ Material formerly appeared in P.U.C.O. No. 20, Part 4, Section 6, Sheet 118

# **NEW WATERFORD EXCHANGE AREA MAP**

/1/



/1/ Material formerly appeared in P.U.C.O. No. 20, Part 4, Section 6, Sheet 119

/1/

# **NEWCOMERSTOWN EXCHANGE AREA MAP**

Children For State Boundary Market For State

/1/ Material formerly appeared in P.U.C.O. No. 20, Part 4, Section 6, Sheet 120

# **NEWPORT EXCHANGE AREA MAP**

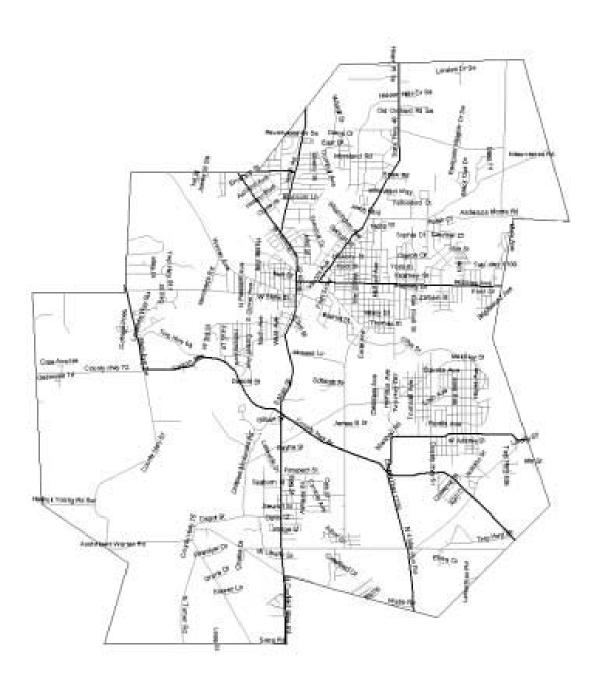
/1/ Material formerly appeared in P.U.C.O. No. 20, Part 4, Section 6, Sheet 121

ATT TN OH-15-0050 Effective: May 19, 2011

/1/

# **NILES EXCHANGE AREA MAP**

/1/



/1/ Material formerly appeared in P.U.C.O. No. 20, Part 4, Section 6, Sheet 122

## **NORTH CANTON EXCHANGE AREA MAP**

/1/



/1/ Material formerly appeared in P.U.C.O. No. 20, Part 4, Section 6, Sheet 123

# **NORTH HAMPTON EXCHANGE AREA MAP**

/1/



/1/ Material formerly appeared in P.U.C.O. No. 20, Part 4, Section 6, Sheet 124

# **NORTH JACKSON EXCHANGE AREA MAP**

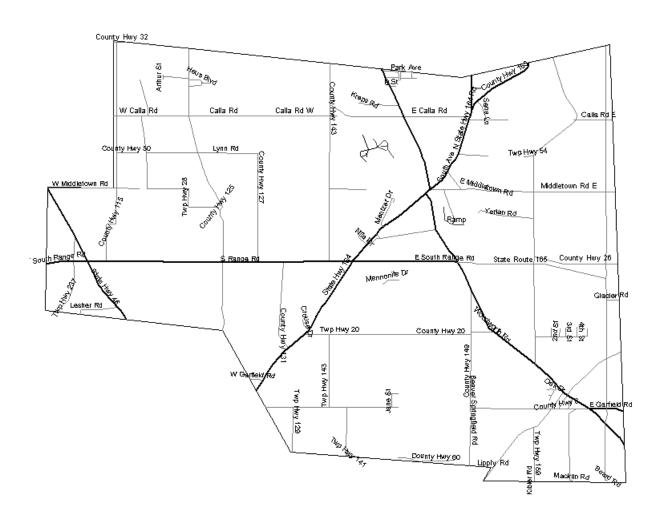
/1/



/1/ Material formerly appeared in P.U.C.O. No. 20, Part 4, Section 6, Sheet 125

# **NORTH LIMA EXCHANGE AREA MAP**

/1/



/1/ Material formerly appeared in P.U.C.O. No. 20, Part 4, Section 6, Sheet 126

# NORTH ROYALTON EXCHANGE AREA MAP

POYR Is Dr Albica Rd Dostrigation Dr Viewad or Blaze York There Dr Goodman pr YOR AIDNE DE VI Parkway Dr CHOI E.O

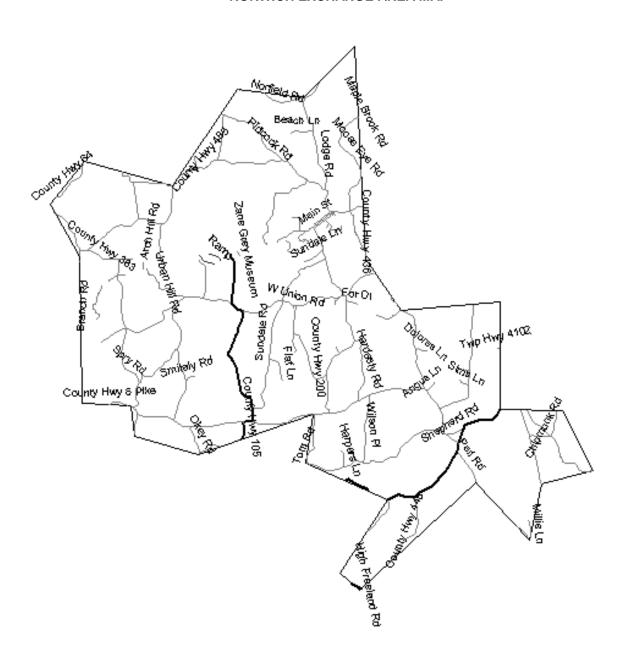
/1/ Material formerly appeared in P.U.C.O. No. 20, Part 4, Section 6, Sheet 127

ATT TN OH-15-0050 Effective: May 19, 2011

/1/

## **NORWICH EXCHANGE AREA MAP**

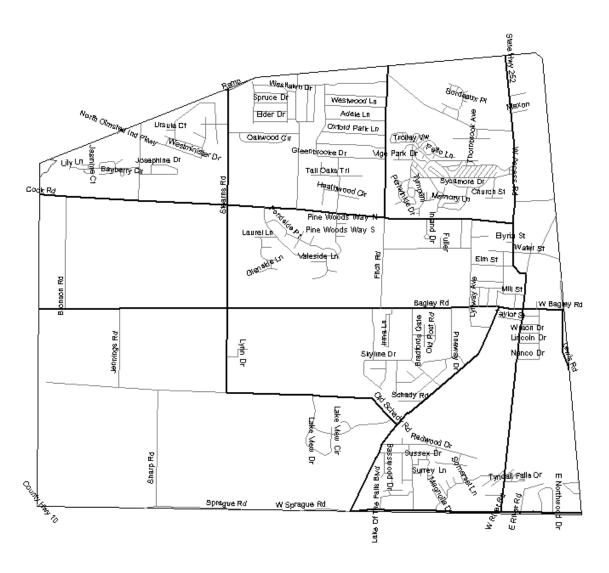
/1/



/1/ Material formerly appeared in P.U.C.O. No. 20, Part 4, Section 6, Sheet 128

## **OLMSTED FALLS EXCHANGE AREA MAP**

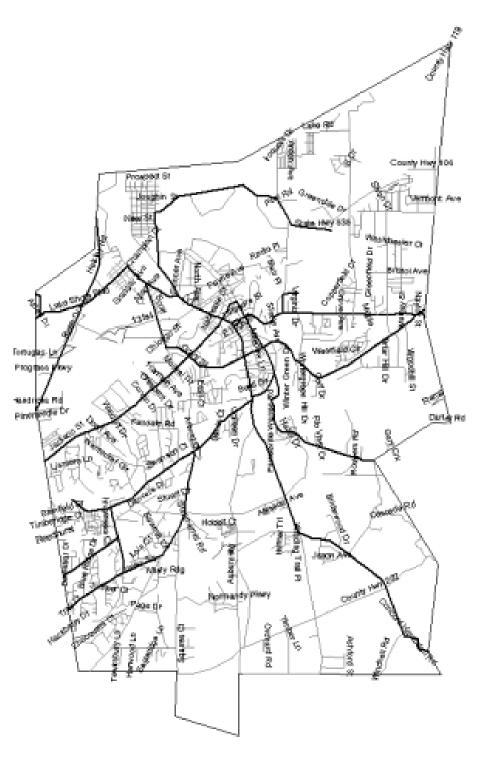
/1/



/1/ Material formerly appeared in P.U.C.O. No. 20, Part 4, Section 6, Sheet 129

# PAINESVILLE EXCHANGE AREA MAP

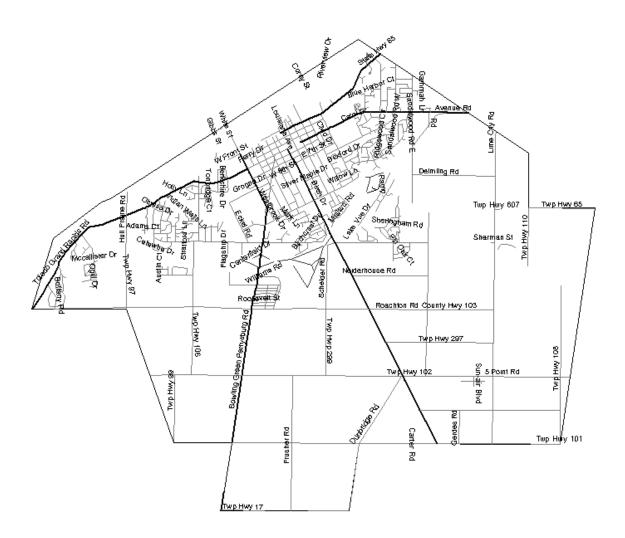
/1/



/1/ Material formerly appeared in P.U.C.O. No. 20, Part 4, Section 6, Sheet 130

# PERRYSBURG EXCHANGE AREA MAP

/1/



/1/ Material formerly appeared in P.U.C.O. No. 20, Part 4, Section 6, Sheet 131

# PHILO EXCHANGE AREA MAP

/1/



/1/ Material formerly appeared in P.U.C.O. No. 20, Part 4, Section 6, Sheet 132

# **PIQUA EXCHANGE AREA MAP**

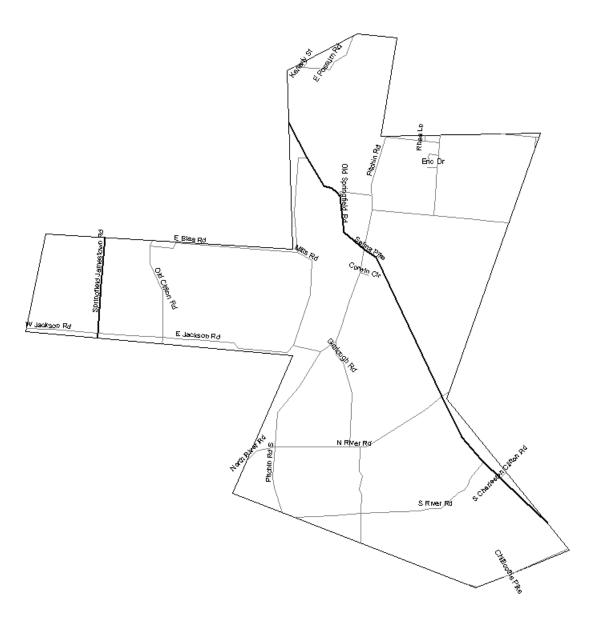
/1/



/1/ Material formerly appeared in P.U.C.O. No. 20, Part 4, Section 6, Sheet 133

# **PITCHIN EXCHANGE AREA MAP**

/1/



/1/ Material formerly appeared in P.U.C.O. No. 20, Part 4, Section 6, Sheet 134

/1/

# **RAINSBORO EXCHANGE AREA MAP**

The the ST. Twp Hw<u>y 3</u>10 County Hyly & B<u>rier Hill</u> Rd Marcon State Park

/1/ Material formerly appeared in P.U.C.O. No. 20, Part 4, Section 6, Sheet 135

Original Sheet 139

# **RAVENNA EXCHANGE AREA MAP**

Nabb Rd

Nabb Rd

Name of Block Rd

Name of Bloc

/1/ Material formerly appeared in P.U.C.O. No. 20, Part 4, Section 6, Sheet 136

ATT TN OH-15-0050 Effective: May 19, 2011

/1/

/1/

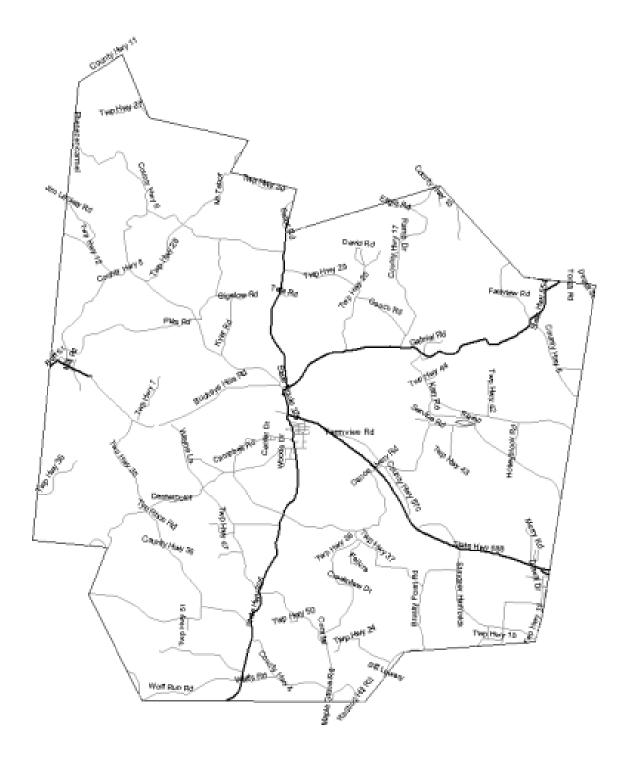
# **REYNOLDSBURG EXCHANGE AREA MAP**



/1/ Material formerly appeared in P.U.C.O. No. 20, Part 4, Section 6, Sheet 137

# **RIO GRANDE EXCHANGE AREA MAP**

/1/



Material formerly appeared in P.U.C.O. No. 20, Part 4, Section 6, Sheet 138 /1/

# **RIPLEY EXCHANGE AREA MAP**

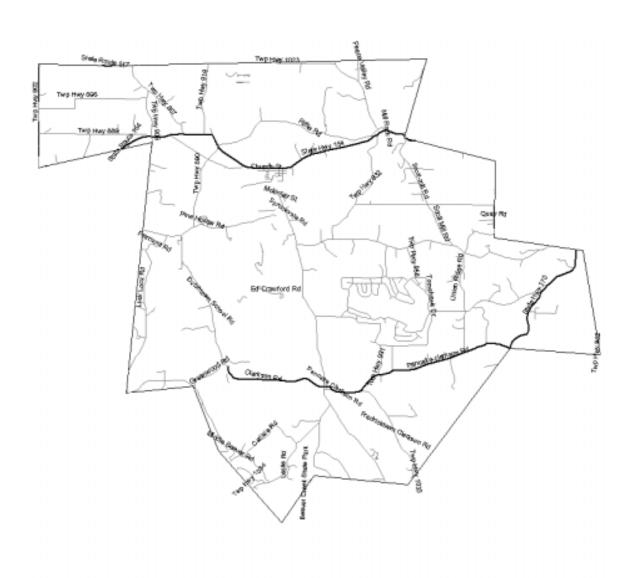
/1/



/1/ Material formerly appeared in P.U.C.O. No. 20, Part 4, Section 6, Sheet 139

# **ROGERS EXCHANGE AREA MAP**

/1/



/1/ Material formerly appeared in P.U.C.O. No. 20, Part 4, Section 6, Sheet 140

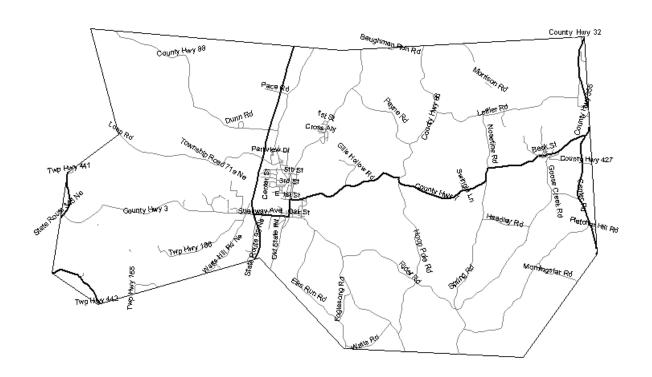
/1/

# **ROOTSTOWN EXCHANGE AREA MAP**

/1/ Material formerly appeared in P.U.C.O. No. 20, Part 4, Section 6, Sheet 141

## **ROSEVILLE EXCHANGE AREA MAP**

/1/



/1/ Material formerly appeared in P.U.C.O. No. 20, Part 4, Section 6, Sheet 142

## **RUSHVILLE EXCHANGE AREA MAP**

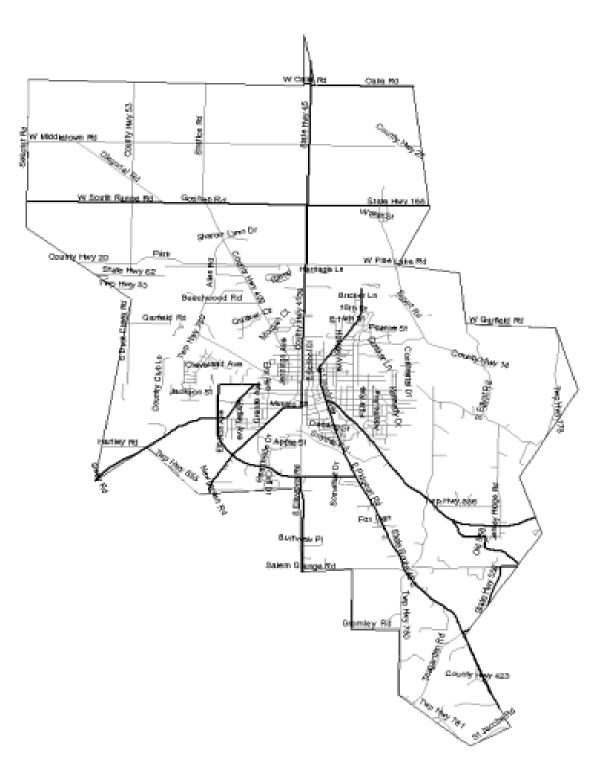
/1/



/1/ Material formerly appeared in P.U.C.O. No. 20, Part 4, Section 6, Sheet 143

## SALEM EXCHANGE AREA MAP

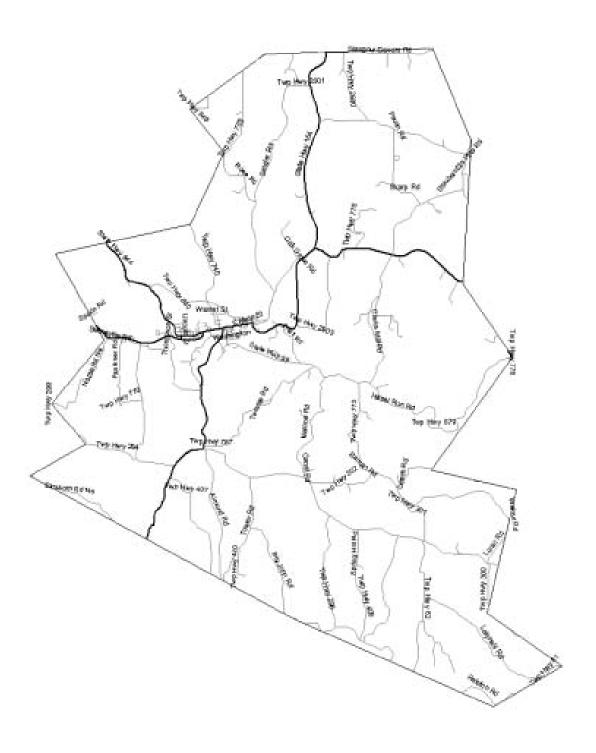
/1/



/1/ Material formerly appeared in P.U.C.O. No. 20, Part 4, Section 6, Sheet 145

## SALINEVILLE EXCHANGE AREA MAP

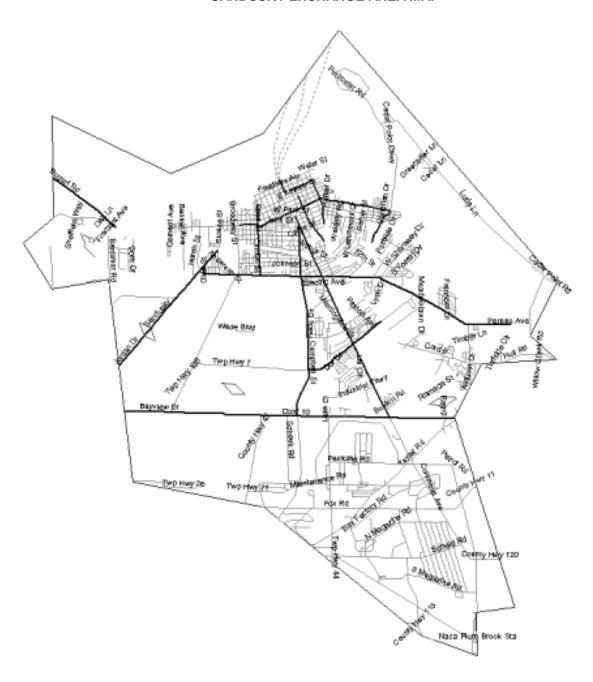
/1/



/1/ Material formerly appeared in P.U.C.O. No. 20, Part 4, Section 6, Sheet 146

# SANDUSKY EXCHANGE AREA MAP

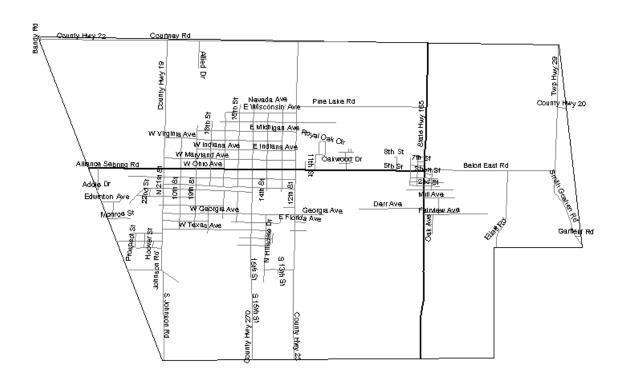
/1/



/1/ Material formerly appeared in P.U.C.O. No. 20, Part 4, Section 6, Sheet 147

## **SEBRING EXCHANGE AREA MAP**

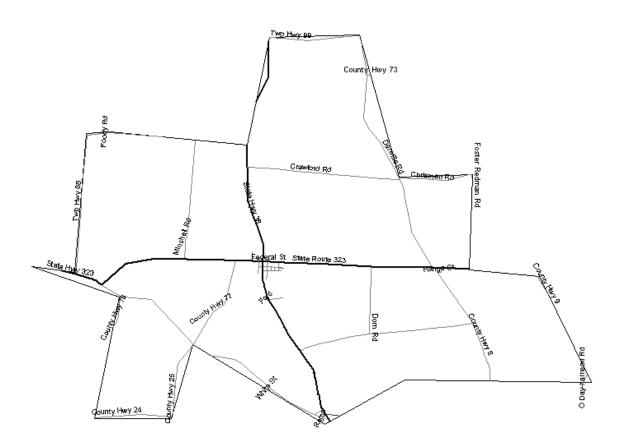
/1/



/1/ Material formerly appeared in P.U.C.O. No. 20, Part 4, Section 6, Sheet 148

## **SEDALIA EXCHANGE AREA MAP**

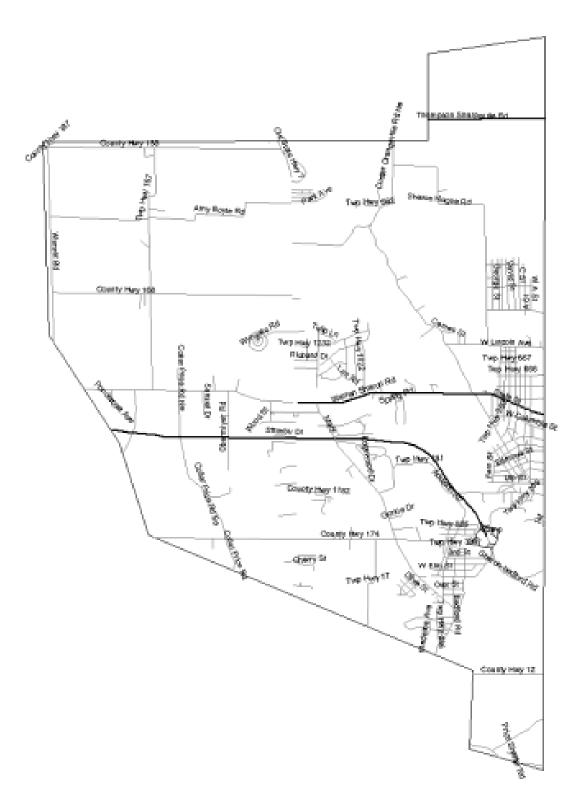
/1/



/1/ Material formerly appeared in P.U.C.O. No. 20, Part 4, Section 6, Sheet 149

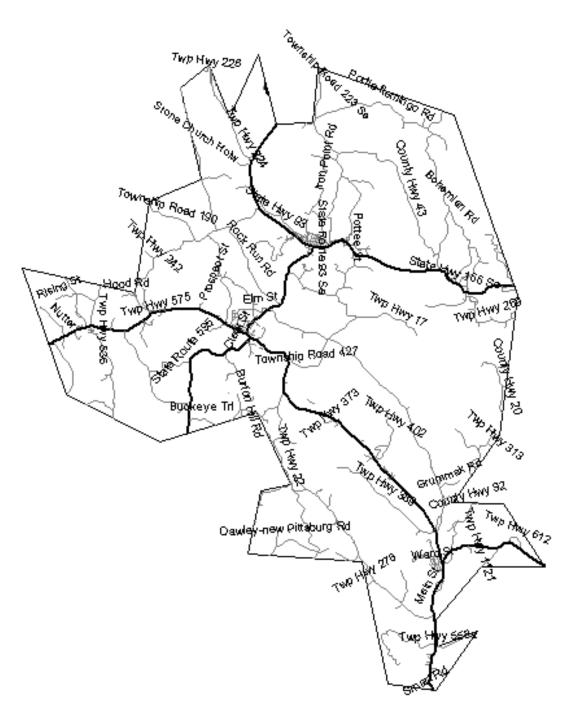
### SHARON EXCHANGE AREA MAP

/1/



/1/ Material formerly appeared in P.U.C.O. No. 20, Part 4, Section 6, Sheet 150

#### **SHAWNEE EXCHANGE AREA MAP**



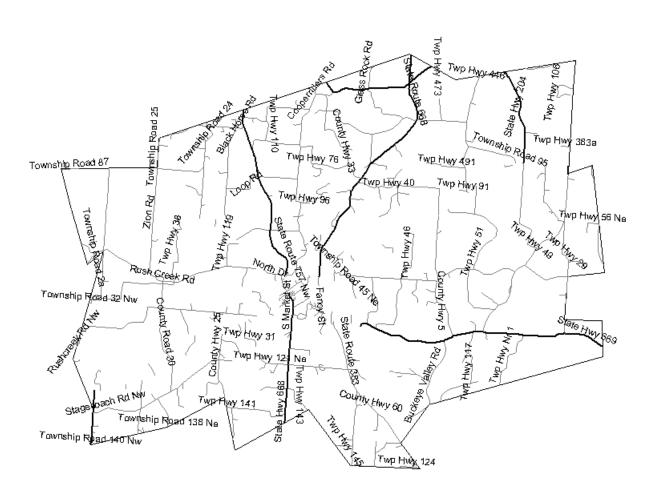
/1/ Material formerly appeared in P.U.C.O. No. 20, Part 4, Section 6, Sheet 151

ATT TN OH-15-0050 Effective: May 19, 2011

/1/

### **SOMERSET EXCHANGE AREA MAP**

/1/



/1/ Material formerly appeared in P.U.C.O. No. 20, Part 4, Section 6, Sheet 152

**SOMERTON EXCHANGE AREA MAP** er Road Rd Dody Ptd

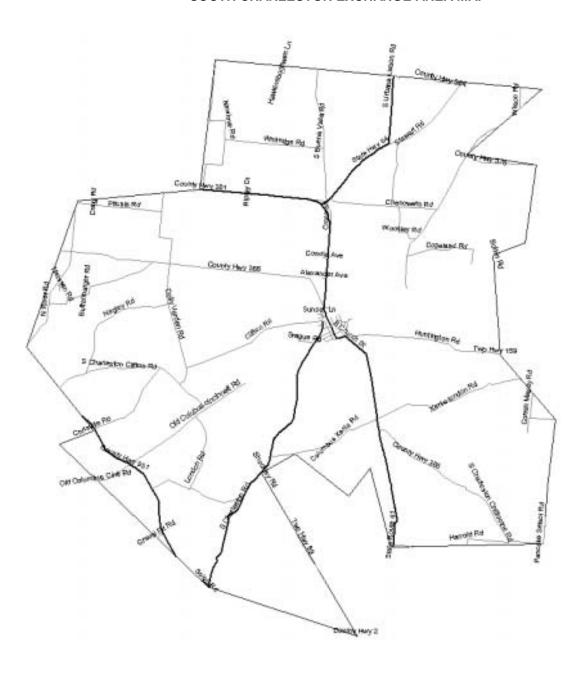
/1/ Material formerly appeared in P.U.C.O. No. 20, Part 4, Section 6, Sheet 153

ATT TN OH-15-0050 Effective: May 19, 2011

/1/

## **SOUTH CHARLESTON EXCHANGE AREA MAP**

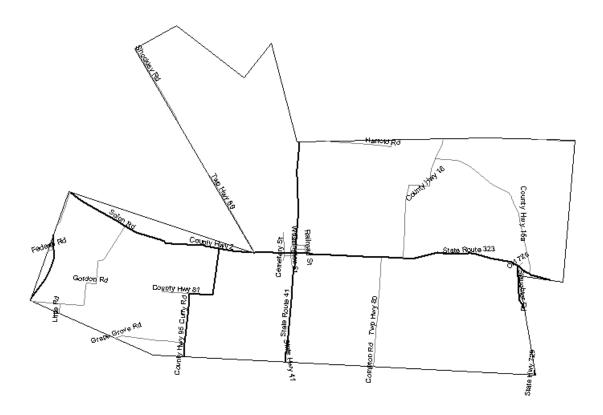
/1/



/1/ Material formerly appeared in P.U.C.O. No. 20, Part 4, Section 6, Sheet 154

## **SOUTH SOLON EXCHANGE AREA MAP**

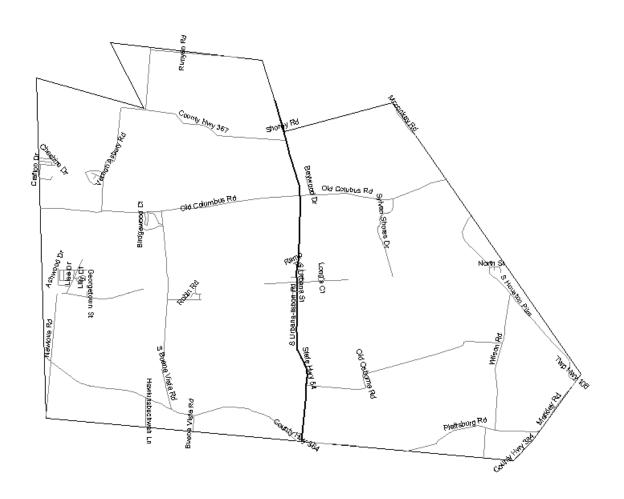
/1/



/1/ Material formerly appeared in P.U.C.O. No. 20, Part 4, Section 6, Sheet 155

## **SOUTH VIENNA EXCHANGE AREA MAP**

/1/



/1/ Material formerly appeared in P.U.C.O. No. 20, Part 4, Section 6, Sheet 156

Original Sheet 159

/1/

## **SPRING VALLEY EXCHANGE AREA MAP**



/1/ Material formerly appeared in P.U.C.O. No. 20, Part 4, Section 6, Sheet 157

## **SPRINGFIELD EXCHANGE AREA MAP**

/1/



/1/ Material formerly appeared in P.U.C.O. No. 20, Part 4, Section 6, Sheet 158

# ST. CLAIRSVILLE (WHEELING AREA EXCHANGE ZONE VIII) MAP

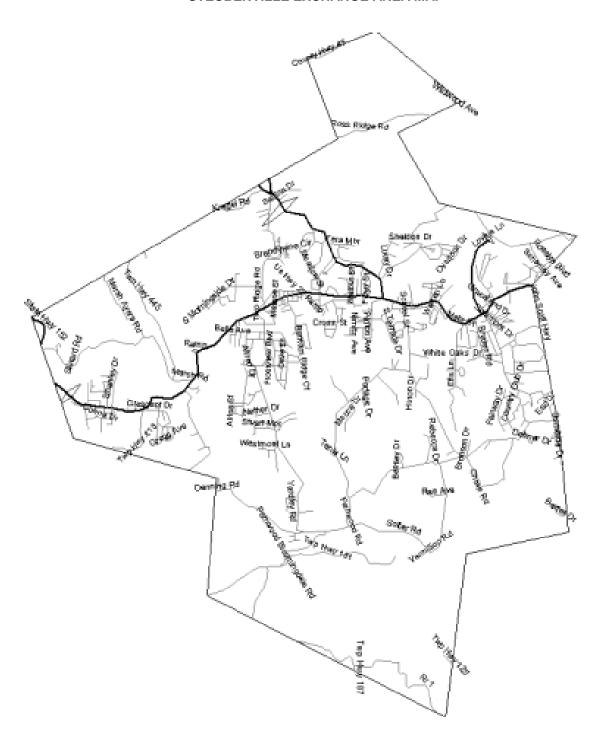
/1/



/1/ Material formerly appeared in P.U.C.O. No. 20, Part 4, Section 6, Sheet 144

## STEUBENVILLE EXCHANGE AREA MAP

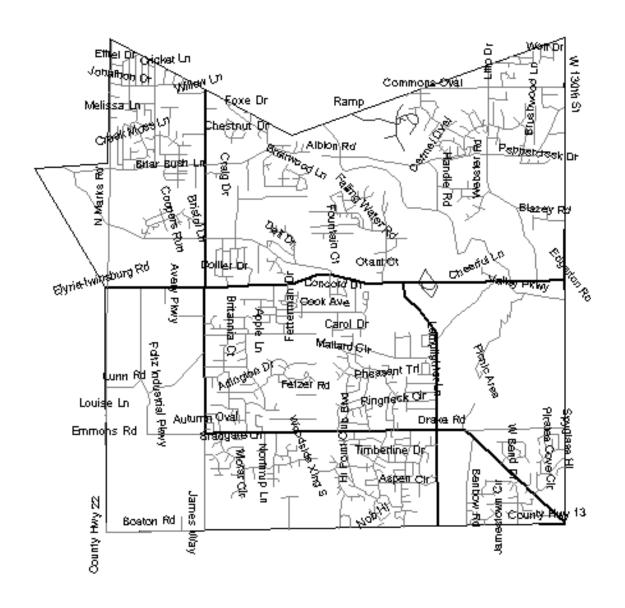
/1/



/1/ Material formerly appeared in P.U.C.O. No. 20, Part 4, Section 6, Sheet 159

### STRONGSVILLE EXCHANGE AREA MAP

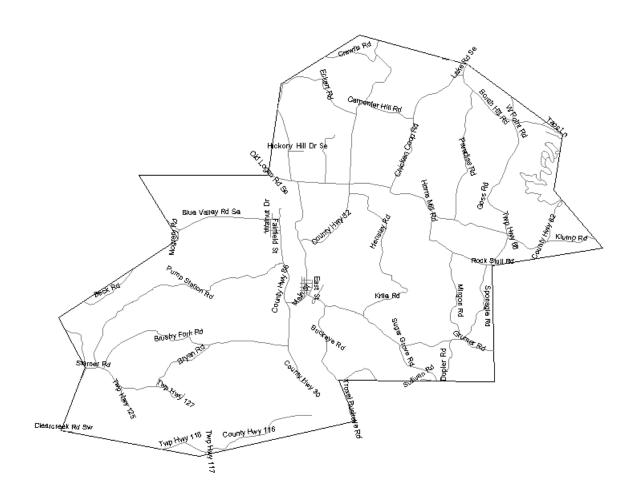
/1/



/1/ Material formerly appeared in P.U.C.O. No. 20, Part 4, Section 6, Sheet 160

## SUGAR GROVE EXCHANGE AREA MAP

/1/



/1/ Material formerly appeared in P.U.C.O. No. 20, Part 4, Section 6, Sheet 161

# SUGAR TREE RIDGE EXCHANGE AREA MAP

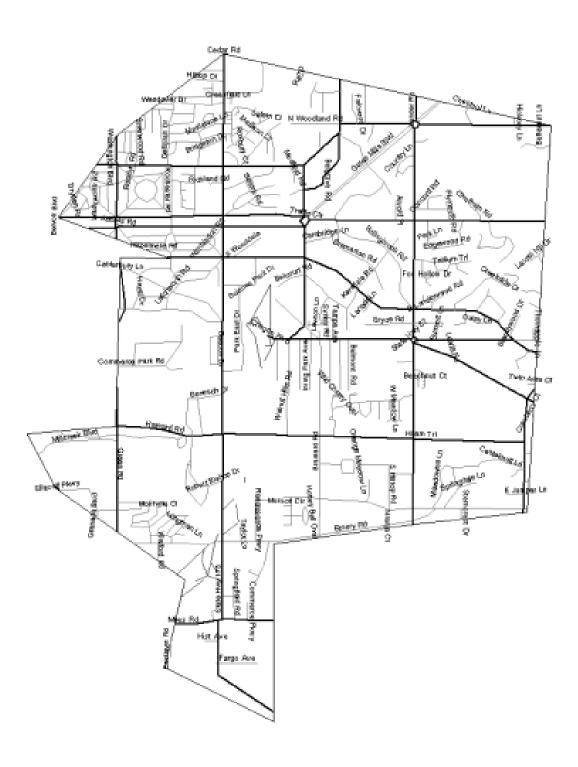
/1/



/1/ Material formerly appeared in P.U.C.O. No. 20, Part 4, Section 6, Sheet 162

## **TERRACE EXCHANGE AREA MAP**

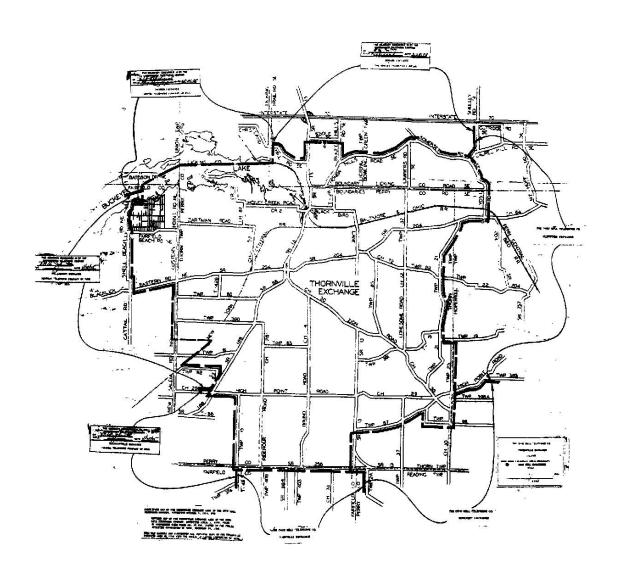
/1/



/1/ Material formerly appeared in P.U.C.O. No. 20, Part 4, Section 6, Sheet 163

## THORNVILLE EXCHANGE AREA MAP

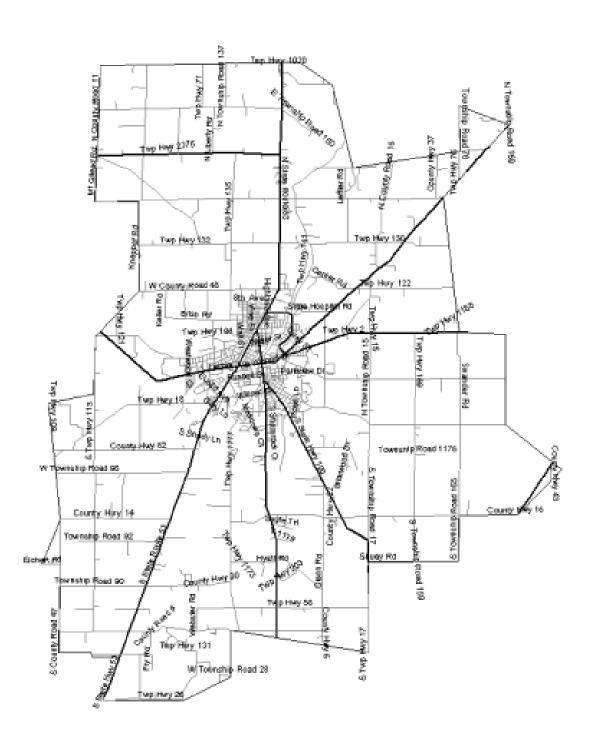
/1/



/1/ Material formerly appeared in P.U.C.O. No. 20, Part 4, Section 6, Sheet 164

## **TIFFIN EXCHANGE AREA MAP**

/1/



/1/ Material formerly appeared in P.U.C.O. No. 20, Part 4, Section 6, Sheet 165

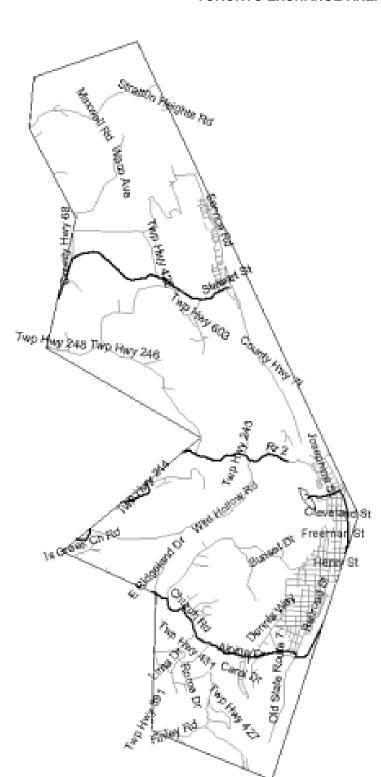
### **TOLEDO EXCHANGE AREA MAP**

/1/



/1/ Material formerly appeared in P.U.C.O. No. 20, Part 4, Section 6, Sheet 166

## **TORONTO EXCHANGE AREA MAP**



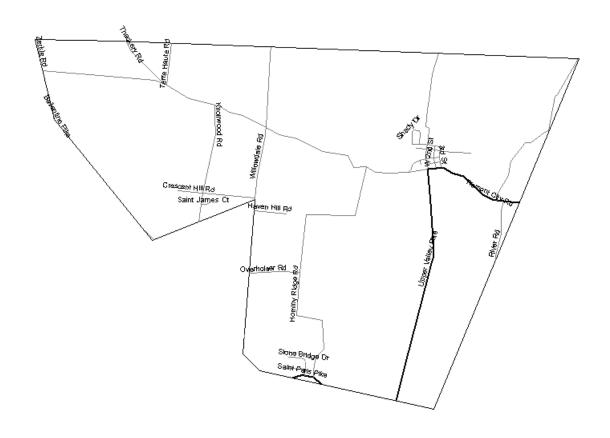
/1/ Material formerly appeared in P.U.C.O. No. 20, Part 4, Section 6, Sheet 167

ATT TN OH-15-0050 Effective: May 19, 2011

/1/

## TREMONT CITY EXCHANGE AREA MAP

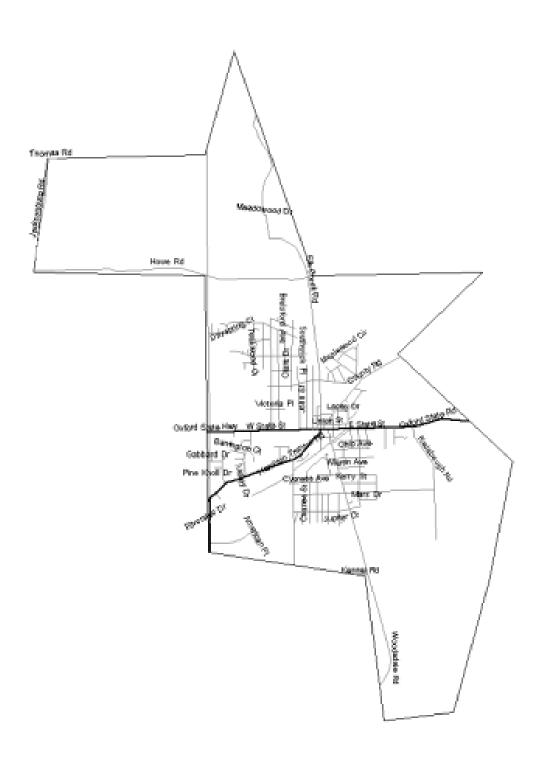
/1/



/1/ Material formerly appeared in P.U.C.O. No. 20, Part 4, Section 6, Sheet 168

## TRENTON EXCHANGE AREA MAP

/1/



/1/ Material formerly appeared in P.U.C.O. No. 20, Part 4, Section 6, Sheet 169

Original Sheet 173

## TRINITY EXCHANGE AREA MAP

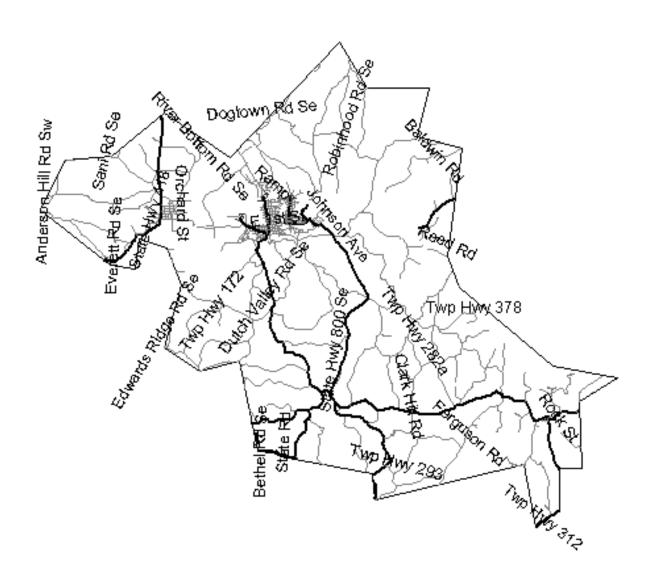
/1/



/1/ Material formerly appeared in P.U.C.O. No. 20, Part 4, Section 6, Sheet 170

## **UHRICHSVILLE EXCHANGE AREA MAP**

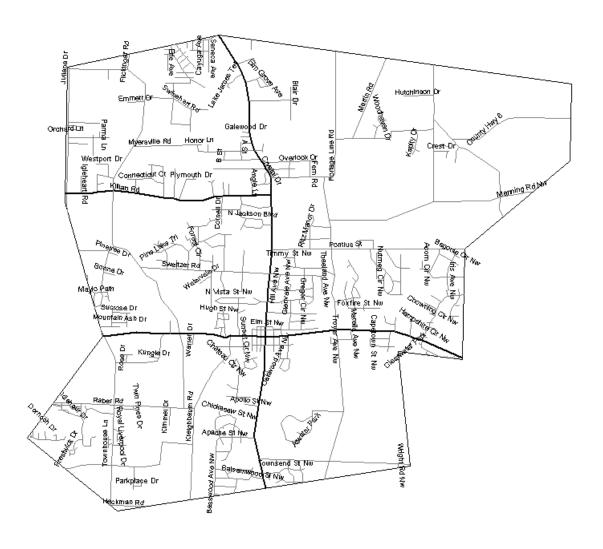
/1/



/1/ Material formerly appeared in P.U.C.O. No. 20, Part 4, Section 6, Sheet 171

## **UNIONTOWN EXCHANGE AREA MAP**

/1/



/1/ Material formerly appeared in P.U.C.O. No. 20, Part 4, Section 6, Sheet 172

/1/

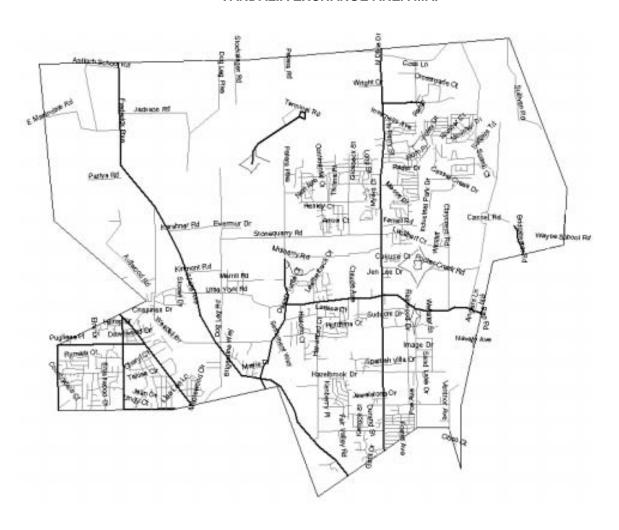
### **UPPER SANDUSKY EXCHANGE AREA MAP**

County Coverate Highway C Ø Ġ State Pr<u>ivate St</u> County Highway 59 Top Hoy 50. Townselp Highway 6 Teep Hery 62. Ė County Read 7/1 County (Hary 71 County Buy 75.

/1/ Material formerly appeared in P.U.C.O. No. 20, Part 4, Section 6, Sheet 173

## **VANDALIA EXCHANGE AREA MAP**

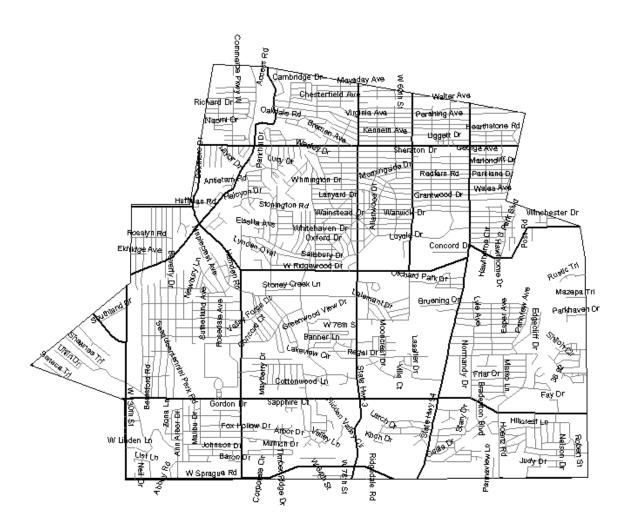
/1/



/1/ Material formerly appeared in P.U.C.O. No. 20, Part 4, Section 6, Sheet 174

### **VICTORY EXCHANGE AREA MAP**

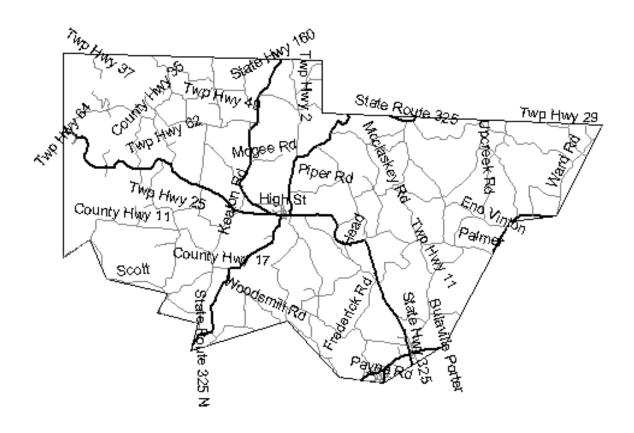
/1/



/1/ Material formerly appeared in P.U.C.O. No. 20, Part 4, Section 6, Sheet 175

### **VINTON EXCHANGE AREA MAP**

/1/



/1/ Material formerly appeared in P.U.C.O. No. 20, Part 4, Section 6, Sheet 176

Original Sheet 180

/1/

## **WALNUT EXCHANGE AREA MAP**

Jan Datis

MULE FOR Card

Berling of State of St

/1/ Material formerly appeared in P.U.C.O. No. 20, Part 4, Section 6, Sheet 177

# **WASHINGTON COURT HOUSE EXCHANGE AREA MAP**

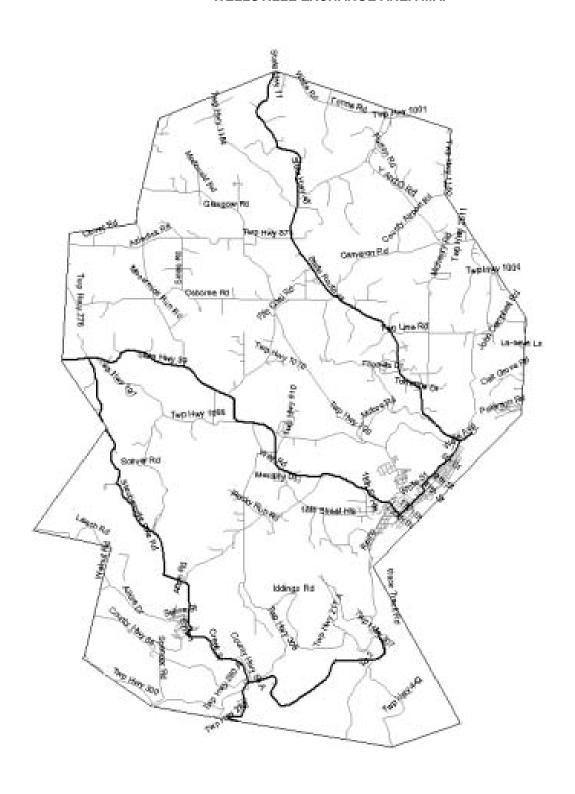
/1/



/1/ Material formerly appeared in P.U.C.O. No. 20, Part 4, Section 6, Sheet 178

# **WELLSVILLE EXCHANGE AREA MAP**

/1/



/1/ Material formerly appeared in P.U.C.O. No. 20, Part 4, Section 6, Sheet 179

# **WEST JEFFERSON EXCHANGE AREA MAP**

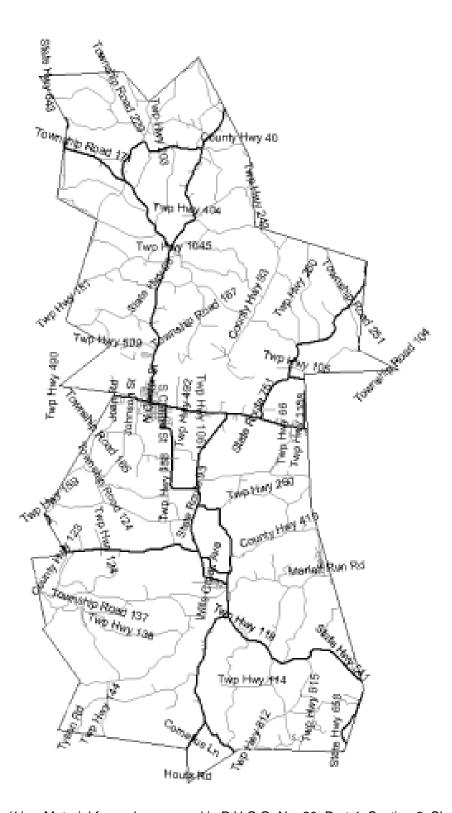
/1/



/1/ Material formerly appeared in P.U.C.O. No. 20, Part 4, Section 6, Sheet 180

/1/

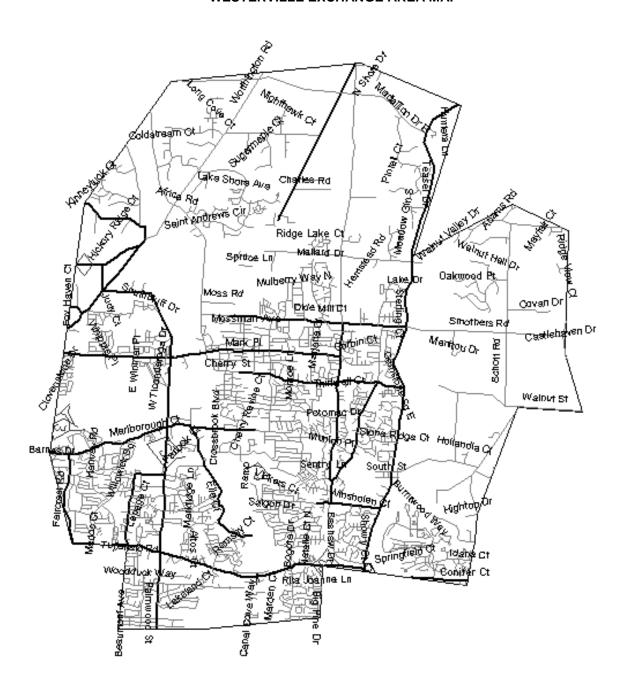
# **WEST LAFAYETTE EXCHANGE AREA MAP**



/1/ Material formerly appeared in P.U.C.O. No. 20, Part 4, Section 6, Sheet 181

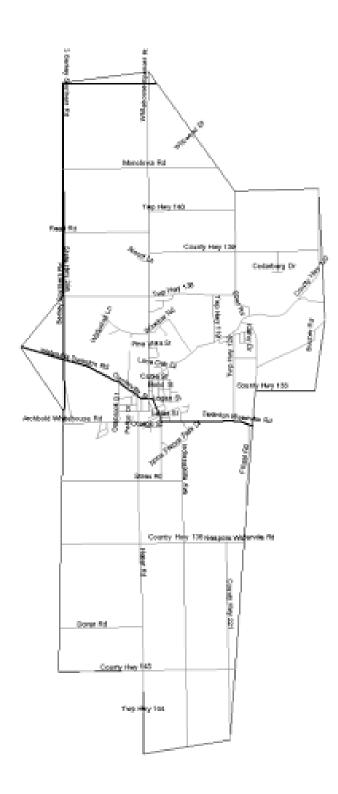
## **WESTERVILLE EXCHANGE AREA MAP**

/1/



/1/ Material formerly appeared in P.U.C.O. No. 20, Part 4, Section 6, Sheet 182

# WHITEHOUSE EXCHANGE AREA MAP



/1/ Material formerly appeared in P.U.C.O. No. 20, Part 4, Section 6, Sheet 183

ATT TN OH-15-0050 Effective: May 19, 2011

/1/

/1/

## **WICKLIFFE EXCHANGE AREA MAP**

Saidwin মধ decembration, Pulpa, Moody Dr. Russelihiursi d (Mantin Rol Gensione Dr Eagle Mills Rd Eagle Rd Phalabant Or ⊖neral: Gr<sup>ap</sup> Ct भू व्हिष्टि पक्षण Serkshilje Hillis Or CLSOS DV Beechwood eagewbola Dr Oakwood D Rogenfa Rid  $b \, \omega_{l} \overline{\omega_{0}}_{FU}$ Palainino Dr Monterey

Dewey Rd

/1/ Material formerly appeared in P.U.C.O. No. 20, Part 4, Section 6, Sheet 184

# **WILLOUGHBY EXCHANGE AREA MAP**

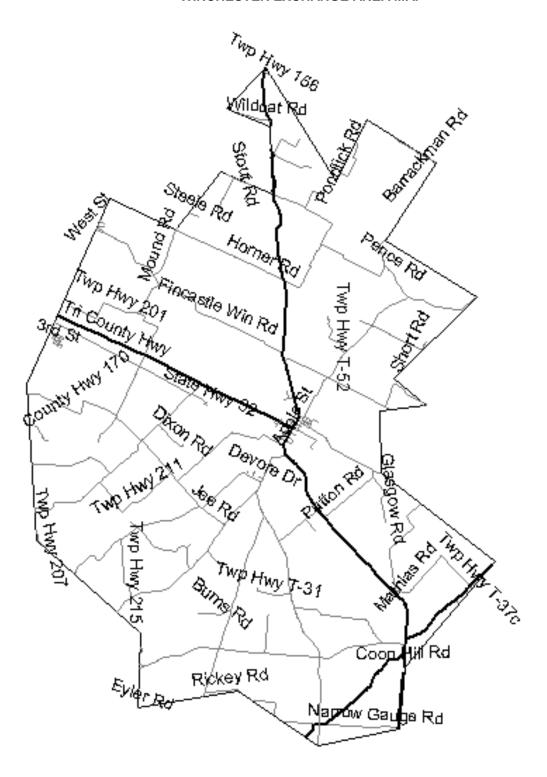
/1/



/1/ Material formerly appeared in P.U.C.O. No. 20, Part 4, Section 6, Sheet 185

### **WINCHESTER EXCHANGE AREA MAP**

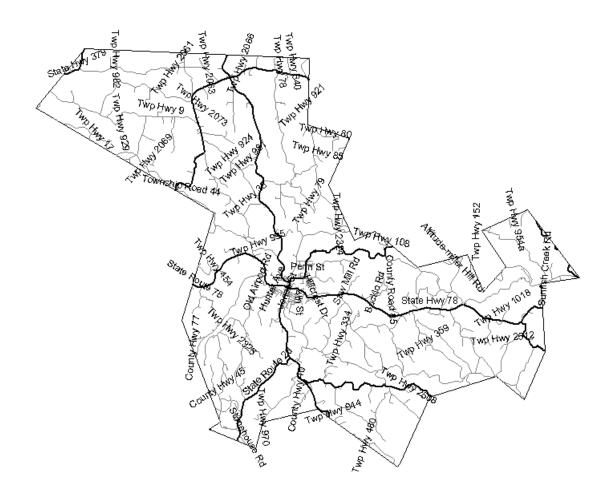
/1/



/1/ Material formerly appeared in P.U.C.O. No. 20, Part 4, Section 6, Sheet 186

# **WOODSFIELD EXCHANGE AREA MAP**

/1/



/1/ Material formerly appeared in P.U.C.O. No. 20, Part 4, Section 6, Sheet 187

# **WORTHINGTON EXCHANGE AREA MAP**

Military St

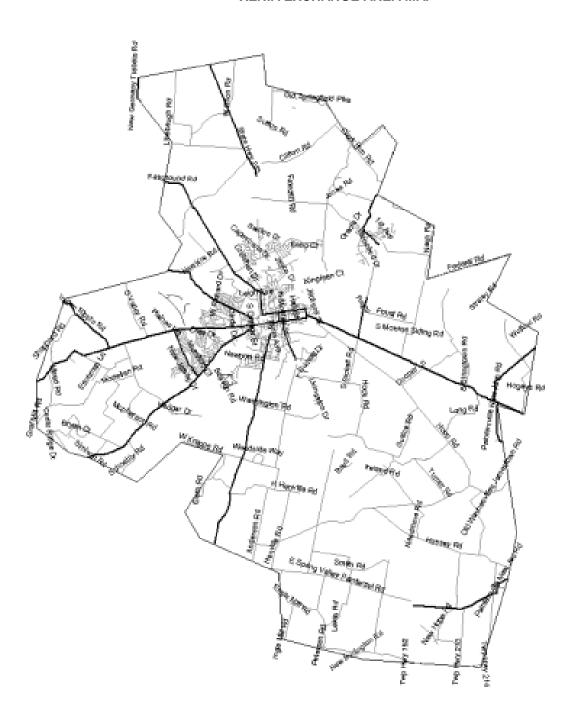
Material formerly appeared in P.U.C.O. No. 20, Part 4, Section 6, Sheet 188 /1/

ATT TN OH-15-0050 Effective: May 19, 2011

/1/

# **XENIA EXCHANGE AREA MAP**

/1/



/1/ Material formerly appeared in P.U.C.O. No. 20, Part 4, Section 6, Sheet 189

/1/

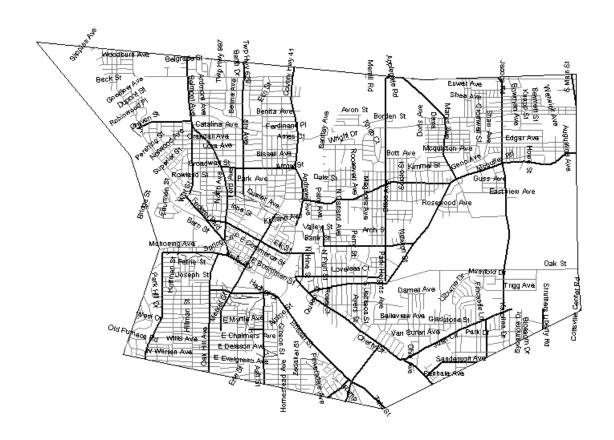
# YELLOW SPRINGS - CLIFTON EXCHANGE AREA MAP

Linepeach Rough Ro

/1/ Material formerly appeared in P.U.C.O. No. 20, Part 4, Section 6, Sheet 190

# YOUNGSTOWN EXCHANGE AREA MAP

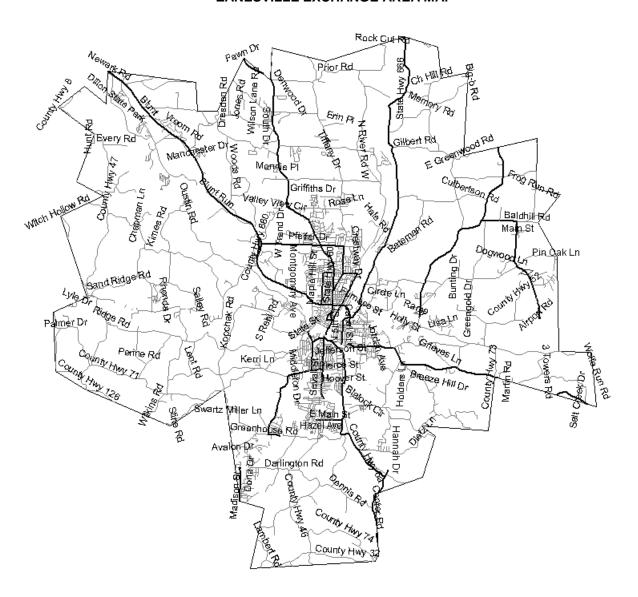
/1/



/1/ Material formerly appeared in P.U.C.O. No. 20, Part 4, Section 6, Sheet 191

## **ZANESVILLE EXCHANGE AREA MAP**

/1/



/1/ Material formerly appeared in P.U.C.O. No. 20, Part 4, Section 6, Sheet 192